#### LONDON BOROUGH OF HILLINGDON

THE HILLINGDON (WAITING AND LOADING RESTRICTION) (CONSOLIDATION)

ORDER 1994 (AMENDMENT) ORDER 2019
THE HILLINGDON (HEATHROW)(ZONE H1)(ON-STREET PARKING PLACES)

(CONSOLIDATION) ORDER 2019 INGDON (HILLINGDON HILL)(RESIDENTS ZONE HN1)

THE HILLINGDON (HILLINGDON HILL)(RESIDENTS ZONE HN1) (ON-STREET PARKING PLACES) (AMENDMENT) ORDER 2019

THE HILLINGDON (ON STREET PARKING PLACES) (WEST DRAYTON/YIEWSLEY) (RESIDENTS) (CONSOLIDATION) ZONES WD1 & WD2 & WD3 & WD4 & WD5 (AMENDMENT) ORDER 2019

THE HILLINGDON (PARKING PLACES) (CONSOLIDATION)

ORDER 1994 (AMENDMENT) ORDER 2019

THE HILLINGDON (FREE PARKING PLACES) (DISABLED PERSONS)
TRAFFIC ORDER 2018 (AMENDMENT) ORDER 2019

Hillingdon Council gives notice that it proposes to make these Orders which will:

- 1. Install 'at any time' waiting restrictions in sections of roads as set out in the schedule to this notice below.
- 2. Remove the following sections of permit holder parking places to facilitate the installation of new or extended vehicle crossings:
  - i) Remove a section of Zone H1 parking place outside No. 14 Victoria Lane, Harlington and replace with 'Monday to Saturday 9am to 5pm' waiting restrictions.
  - ii) Remove a section of Zone WD5 parking place outside No. 5 Bagley Close, West Drayton and replace with 'Monday to Friday 9am to 5pm' waiting restrictions.
  - iii) Remove a section of Zone HN1 parking place outside No. 25 Vine Lane, Hillingdon and replace with 'Monday to Friday 9am to 5pm' waiting restrictions.
  - iv) Remove a section of shared use Zone H1 and pay & display parking place outside No. 11 New Road, Harlington and replace with 'Monday to Saturday 9am to 5pm' waiting restrictions.
- 3. Extend the existing 'at any time' loading restrictions in the section George Street, Uxbridge southwest of the main entrance to Harman House by 21 metres.
- 4. Convert the existing pay & display parking bay outside No. 61 Belmont Road, Uxbridge to a blue badge disabled parking bay, shorten the existing 'at any time' waiting and loading restrictions by 1.5 metres to accommodate a short extension to the existing bay length.
- 5. Proposed reduction of the Zone N and NB permit holder parking place on Carew Road, Northwood opposite Viceroy Court adjacent the vehicle access leading to St Helen's School. Reduce parking place by 5 metres and replace with 'Monday to Friday 1pm to 2pm' waiting restrictions.
- 6. Install blue badge disabled parking bays at the following locations:
  - i) Opposite No. 2 Commonwealth Avenue, Hayes
  - ii) Outside No. 131 Collingwood Road, Hillingdon
  - iii) Outside No. 98 Queens Walk, Ruislip
  - iv) Outside No. 10 Roman Close, Harefield
  - v) Rear of No. 11 Maygoods View, Cowley (in Dagnall Crescent)
- 7. Convert the existing Zone NWH permit holder parking place outside No. 106 Northwood Way, Northwood to a blue badge disabled parking bay.
- 8. Convert the existing Zone U6 permit holder parking place opposite No. 7 Wellington Road, Uxbridge to a general use blue badge disabled parking bay.
- 9. Remove the following redundant blue badge disabled parking bays:
  - i) Outside No. 107 Wimborne Avenue, Hayes
  - ii) Outside No. 43 Beechwood Avenue, Ruislip
  - iii) Outside No. 92 Barnhill Road, Hayes
  - iv) Outside No. 104 Harmondsworth Road, West Drayton
  - v) Outside No. 102 Yeading Lane, Hayes
  - vi) Outside No. 276 West End Road, Ruislip
  - vii) Outside No. 38 Myrtle Avenue, Ruislip
  - viii) Outside No. 63 Cedars Drive, Hillingdon
  - ix) Outside No. 49 Whitethorn Avenue, West Drayton
  - x) Outside No. 193 Whitethorn Avenue, West Drayton

Copies of the notice of proposals, proposed Orders together with full details, plans and the Council's statement of reasons for the proposals can be seen at Charville, Eastcote, Harefield, Harlington, Hayes End, Manor Farm, Northwood, Northwood Hills, Oak Farm, Ruislip Manor, South Ruislip, Uxbridge, West Drayton, Yeading and Yiewsley libraries and by appointment at Civic Centre, Uxbridge during normal

office hours until 18<sup>th</sup> September 2019. Further information can be obtained by telephoning Residents Services on 01895 250631. If you wish to comment on, or object to the proposals please write by 18<sup>th</sup> September 2019, stating grounds for objection and your home address to Transport & Projects, Residents Services, Civic Centre, Uxbridge, Middlesex UB8 1UW quoting reference 3N/04/28/08/19. Dated this the 28<sup>th</sup> day of August 2019.

JEAN PALMER,

Deputy Chief Executive & Corporate Director of Residents Services.

#### **SCHEDULE**

#### PROPOSED 'AT ANY TIME' WAITING RESTRICTIONS

BRACKENHILL, RUISLIP - Various sections of double yellow lines within the access road fronting Brackenhill.

RICKMANSWORTH ROAD, NORTHWOOD - Extension of the existing double yellow lines on the southwest side of the of road, southeast of the junction with Maxwell Road continuing past the junction with Hills Lane up to the edge of the dropped kerb leading to Ivy Walk.

HILLS LANE, NORTHWOOD - At the junction with Rickmansworth Road.

SIDMOUTH DRIVE. RUISLIP -

- i) Near the dropped kerb leading to rear access road behind the even numbered properties on Dartmouth Road.
- ii) Near the dropped kerb leading to rear access road behind the even numbered properties on Thurlstone Road.

BOSTON GROVE, RUISLIP - At the junction St Catherines Road.

ST CATHERINES ROAD, RUISLIP

- i) At the junction where both arms of St Catherines Road meet with Boston Grove.
- ii) At the junction with Bury Avenue and Standale Grove.

#### STANDALE GROVE, RUISLIP

- i) At the junction with Bury Avenue and St Catherines Road.
- ii) Along the northeastern side of Standale Grove between the junction with St Catherines Road and Bury Avenue, extending around the corner to outside Nos. 74 & 78 Standale Grove.
- iii) At the junction of the northeastern most arm of Standale Grove leading to Nos. 2 to 64.
- iv) On the inside of the corner next to No. 9 Standale Grove.

ADDISON CLOSE, NORTHWOOD - At the junction with Addison Way.

ADDISON WAY, NORTHWOOD - At the junction with Addison Close.

FAIRHOLME CRESCENT, HAYES - Extend the existing double yellow lines outside No. 170 Fairholme Crescent by 4.8 metres up to where footway parking is permitted.

PINE GARDENS, RUISLIP - At the junction with Springfield Gardens within the lay-by next to the entrance to the park.

SPRINGFIELD GARDENS, RUISLIP - At the junction with Pine Gardens within the lay-by next to the entrance to the park.

#### AYLES ROAD, HAYES

- i) On both sides of the gap between the islands which separate the two carriageways of Ayles Road near the junctions with Morrison Road and Wolfe Close.
- ii) On both sides of the gap between the islands which separate the two carriageways of Ayles Road near the junctions with Bevin Road and Montcalm Close.

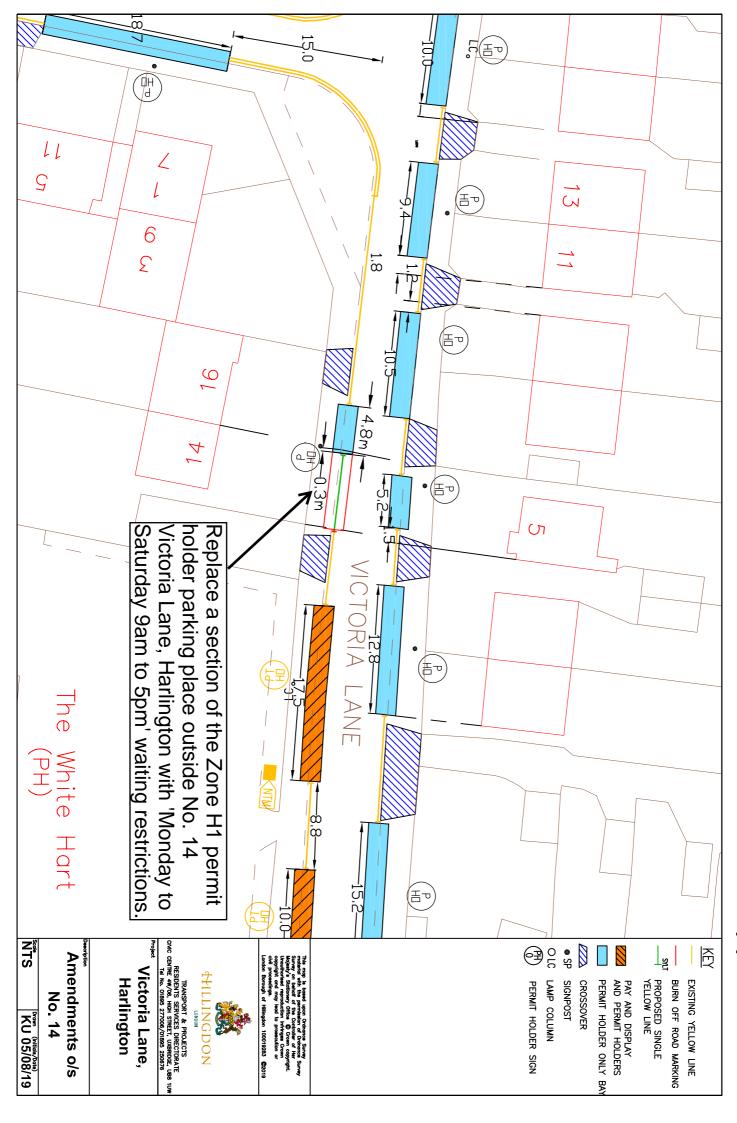
#### STATEMENT OF REASONS

The proposed installation of 'at any time' waiting and loading restrictions are intended to remove obstructive parking to assist the free flow of traffic and promote road safety.

The proposed removal of sections of permit holder parking places is intended to provide clear access to soon to be created or existing off-street parking areas.

The proposed disabled parking bays are intended to benefit disabled people by providing parking bays for the sole use of "blue badge" holders. Redundant bays will be removed to provide more parking for residents and their visitors.

# Appendix A



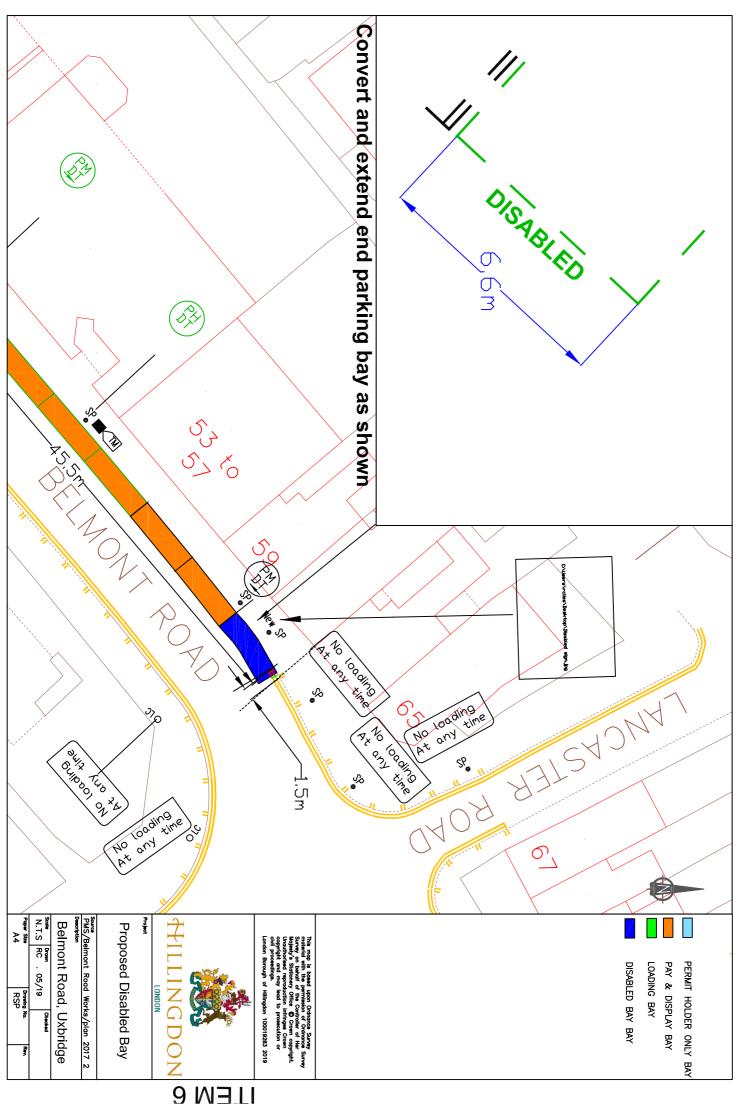
# permit holder parking place outside No. 5 Bagley Close, West Drayton with 'Monday to Friday 9am to 5pm' Replace a section of the Zone WD5 waiting restrictions. 1 15.8 multiple dropped kerbs 2 t NTS TRANSPORT & PROJECTS RESIDENTS SERVICES DIRECTORATE CNC CENTRE 4W/06, HIGH STREET, UMBRIDGE, UBB 1UW Tel No. 01885 277006/01885 250676 OLC LAMP COLUMN Amendments o/s **Bagley Close,** HILLINGDON **West Drayton** SIGNPOST CROSSOVER PERMIT HOLDER ONLY BAY PERMIT HOLDER SIGN EXISTING YELLOW LINE BURN OFF ROAD MARKING PROPOSED SINGLE YELLOW LINE No. 5 h of Hillingdon 100019283 @2019 KU 05/08/19

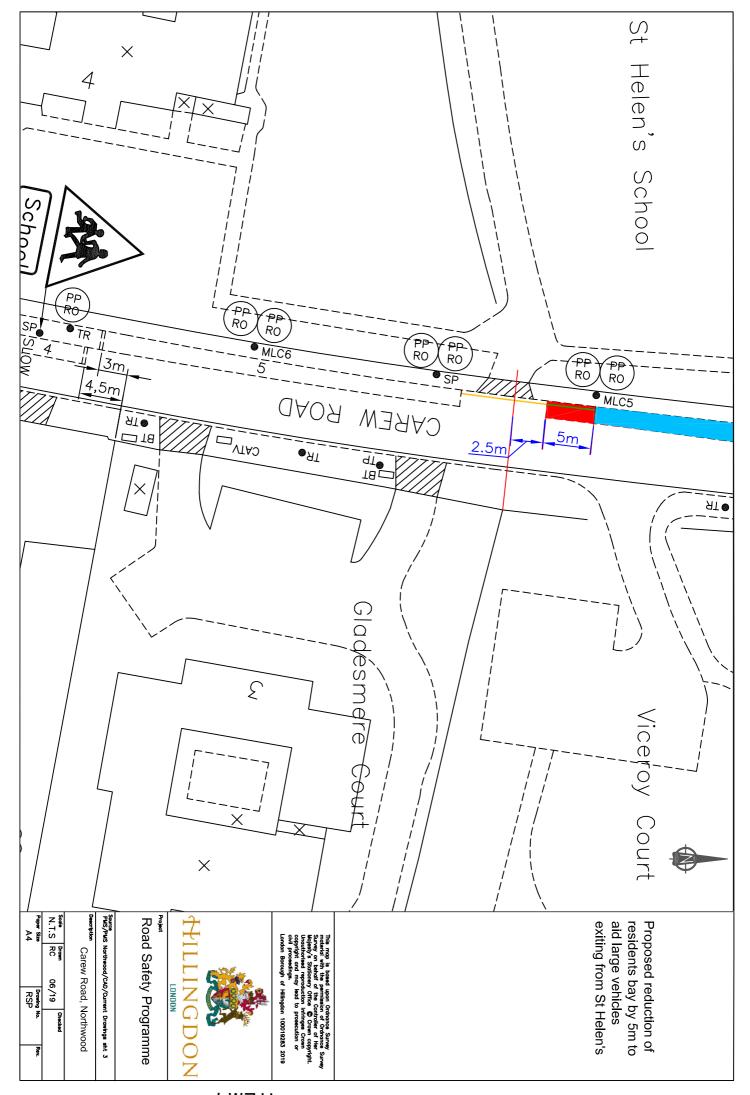
Appendix B

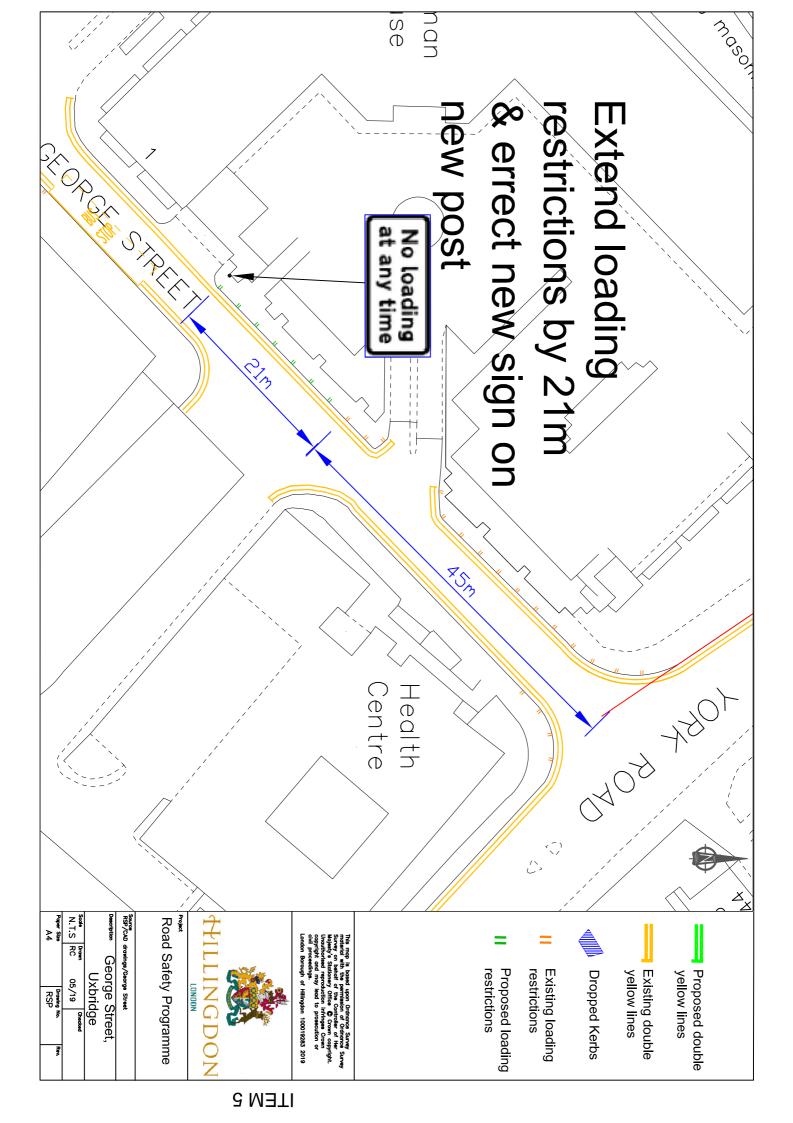
## 7 permit holder parking place outside No. Replace a section of the Zone HN1 Friday 9am to 5pm' waiting restrictions. 25 Vine Lane, Hillingdon with 'Monday to 31 PH 21 P用 LC。 X37 ZEI 97 NTS TRANSPORT & PROJECTS RESIDENTS SERVICES DIRECTORATE CWC CENTRE 4W/08, HIGH STREET, UJBRIDGE, UBB 1UV Tal No. 01885 277006/01885 250878 (A) (F) OLC LAMP COLUMN Amendments o/s Tર્જ્ઞ HILLINGDON SIGNPOST CROSSOVER PERMIT HOLDER ONLY BAY EXISTING YELLOW LINE Vine Lane, BURN OFF ROAD MARKING PERMIT HOLDER SIGN PROPOSED SINGLE YELLOW LINE Hillingdon ZONE EXIT SIGN ZONE ENTRY SIGN No. 25 h of Hillingdon 100019283 ©2019 KU 05/08/19

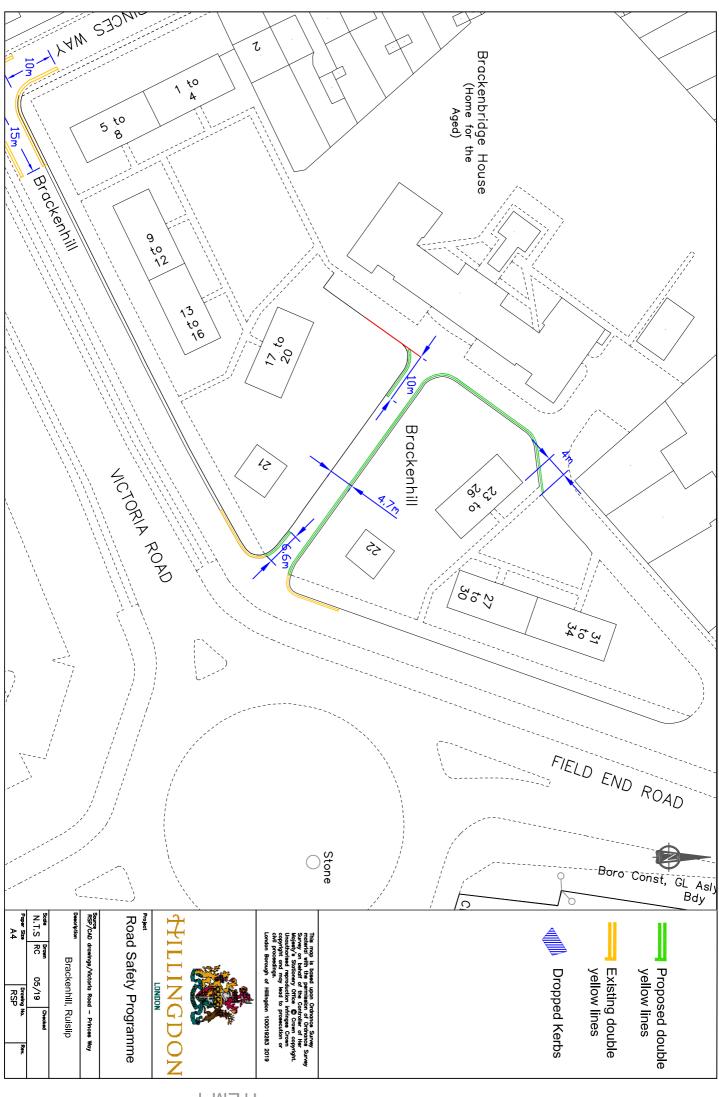
Appendix C

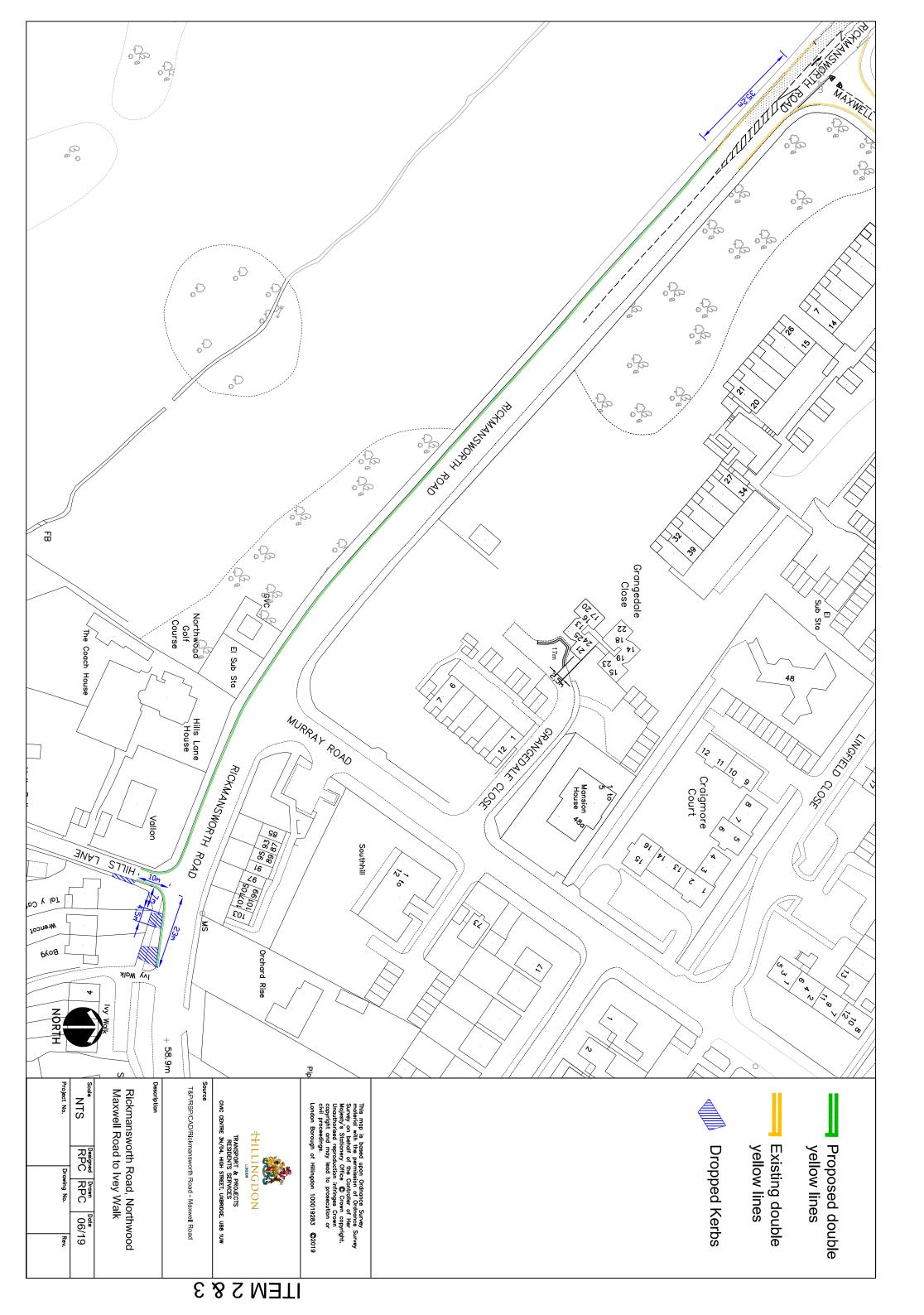
### DYLT 2 DYLT FP 2 HŢ ZEN PT HU °S۷ ZE: MLC 9.2m w0'S $\Box$ IC 1B 9m5m SV L 92 • to 5pm' waiting restrictions parking place outside No. 11 New Road, Replace a section of the shared use Zone H1 permit holders or pay & display Id IH Harlington with 'Monday to Saturday 9am ۷۵۰۰۷۶ 1,0m FP 2 SH Appendix D NTS TRANSPORT & PROJECTS RESIDENTS SERVICES DIRECTORATE CWC CENTRE 4W/06, HIGH STREET, UXBRIDGE, UBB 1UV Tel No. 01895 277006/01895 250676 e Sp OLC LAMP COLUMN Amendments o/s Tइ HILLINGDON **Harlington** BURN OFF ROAD MARKING EXISTING YELLOW LINE New Road, PROPOSED SINGLE YELLOW LINE PERMIT HOLDER SIGN SIGNPOST CROSSOVER PAY AND DISPLAY AND PERMIT HOLDERS No. 11 of Hillingdon 100019283 ©2019 KU 07/08/19

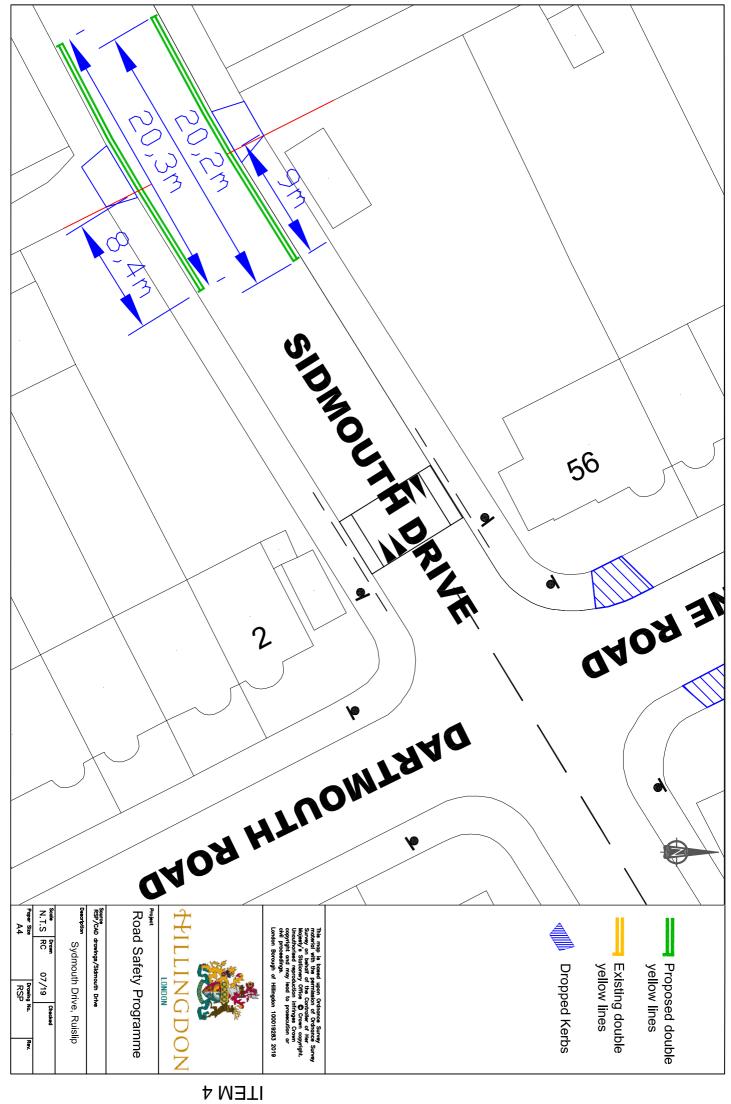


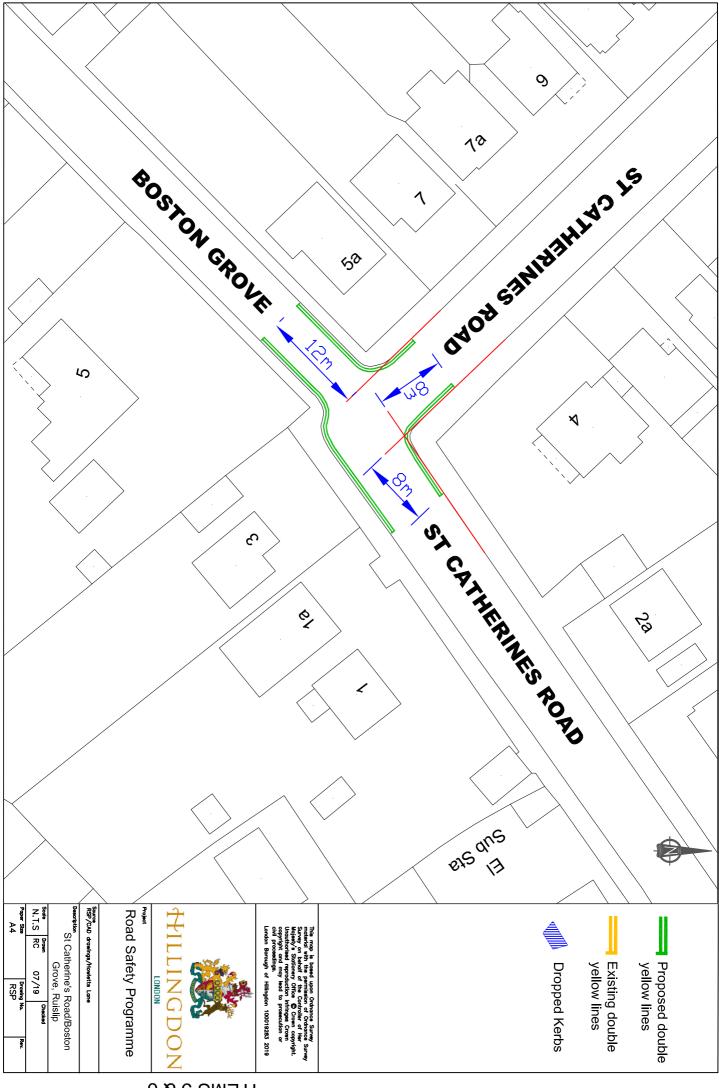


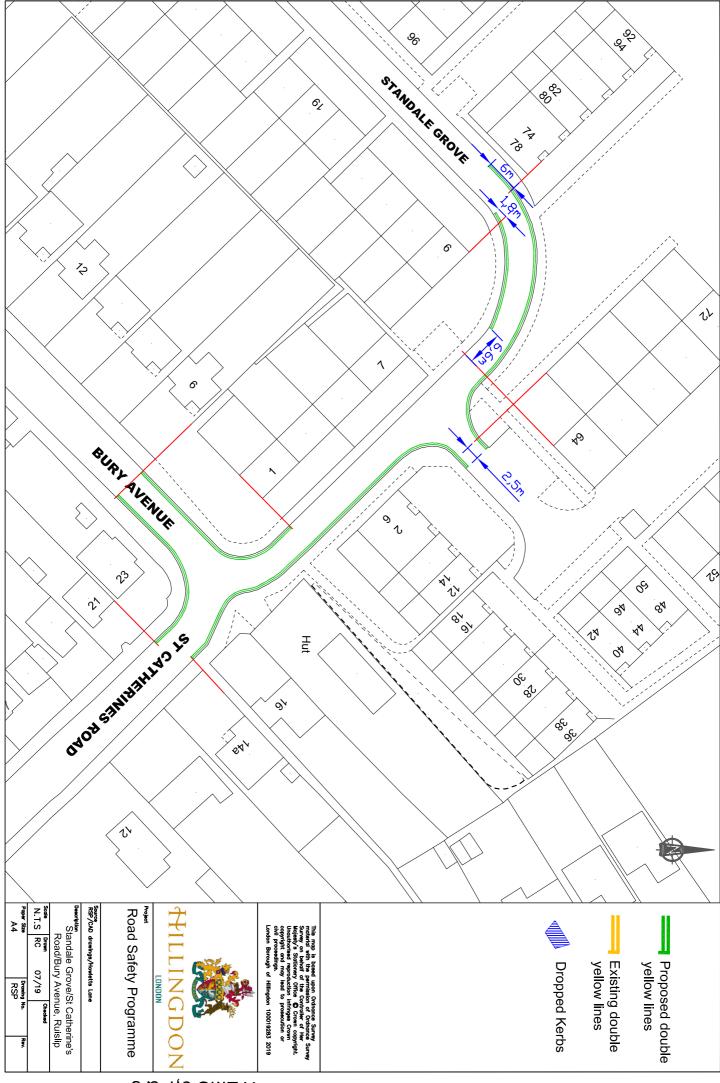












01 & 6 SM3TI

