## LONDON BOROUGH OF HILLINGDON THE HILLINGDON (WAITING AND LOADING RESTRICTION) (CONSOLIDATION) ORDER 1994 (AMENDMENT) ORDER 2018 THE HILLINGDON (ON STREET PARKING PLACES) (NORTHWOOD HILLS) (RESIDENTS) ZONE NWH ORDER 2018

Hillingdon Council gives notice that it proposes to make these Orders which will: **1. Establish permit parking places (operational between 'Monday to Friday 1pm to 2pm') in** which a vehicle may be left during the permitted hours if it displays a valid Zone NWH permit in the sections of roads set out in Schedule 1 to this notice.

2. Impose waiting restrictions operational between 'Monday to Friday 1pm to 2pm' with sections of double yellow lines to prevent obstructive parking within sections of the roads as set out in Schedule 1 to this notice.

3. Impose 'at any time' waiting restrictions on the sections of road as set out in Schedule 2 to this notice.

4. Extend the existing 'Monday to Friday 10am to 11am and between 2pm to 3pm Monday to Friday' waiting restrictions in Lawson Gardens, Northwood Hills throughout the rest of the road and install double yellow lines opposite Nos. 11 to 13 Lawson Gardens.

**RESIDENTS PERMITS** - £0 - 1st vehicle, all subsequent - £40 per annum.

**VISITORS VOUCHERS** - First book of 10 per household per annum- free. £5 - per book of 10 thereafter. Copies of the notice of proposals, proposed Orders together with full details, plans and the Council's statement of reasons for the proposals can be seen at Northwood Hills Library and by appointment at, Civic Centre, Uxbridge during normal office hours until 31<sup>st</sup> October 2018. Further information can be obtained by telephoning Residents Services on 01895 250631. If you wish to comment on, or object to the proposals please write by 31<sup>st</sup> October 2018, stating grounds for objection and your home address to Transport & Projects, Residents Services, Civic Centre, Uxbridge, Middlesex UB8 1UW quoting reference 3N/04/7.16. Dated this the 10<sup>th</sup> day of October 2018.

JEAN PALMER,

Deputy Chief Executive & Corporate Director of Residents Services.

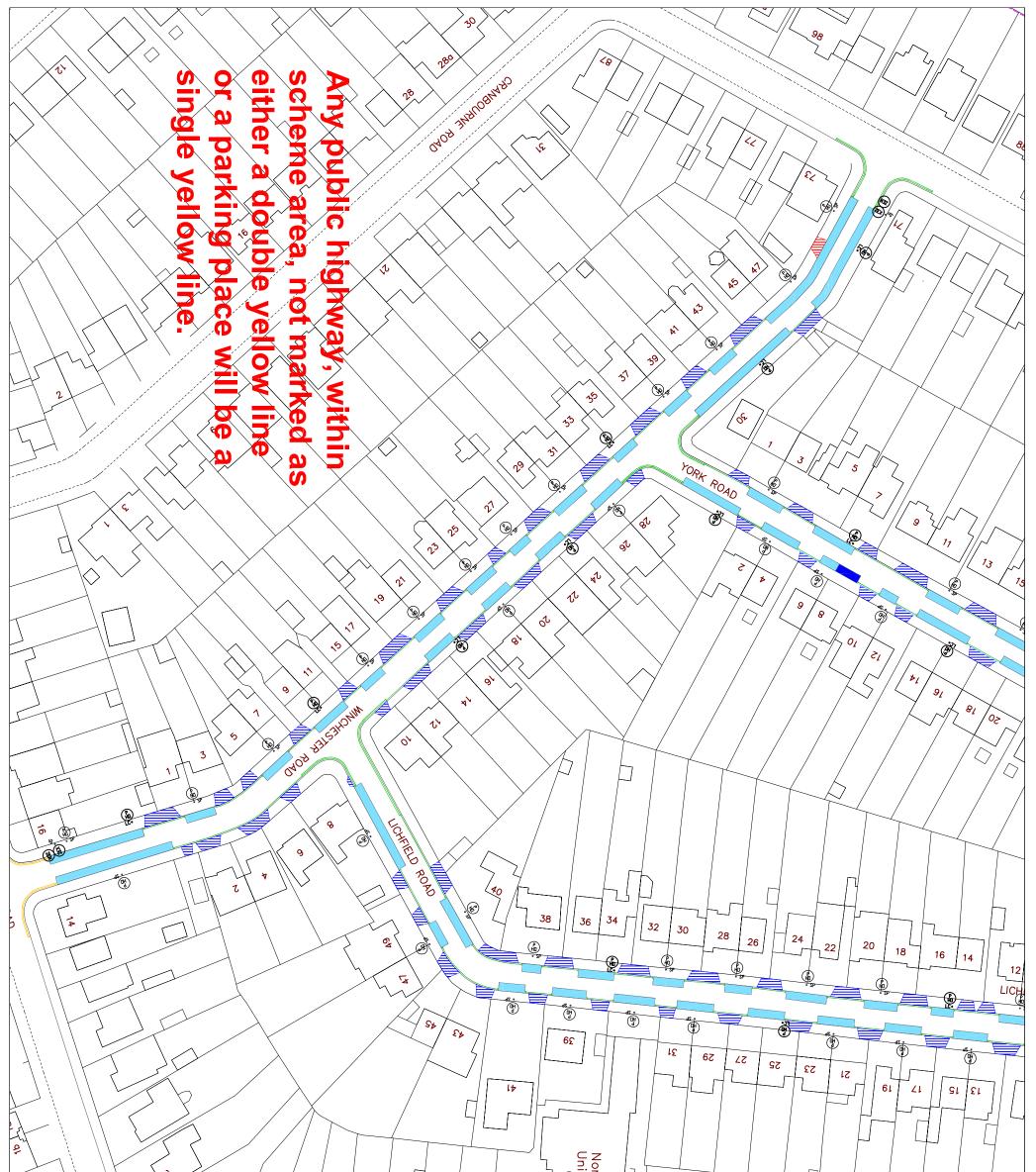
SCHEDULE 1 - Proposed Northwood Hills Parking Management Scheme Zone NWH BRIARWOOD DRIVE, NORTHWOOD HILLS COLCHESTER ROAD, NORTHWOOD HILLS FERNDOWN, NORTHWOOD HILLS JOEL STREET (Between The Junctions With Pinner Road And Colchester Road), NORTHWOOD HILLS NORTHWOOD WAY (Between the junctions with Pinner Road and Hillside Road), NORTHWOOD HILLS OAKDALE AVENUE, NORTHWOOD HILLS POTTER STREET (Between the junctions with Pinner Road and Hillside Road), NORTHWOOD HILLS RYEFIELD CRESCENT, NORTHWOOD HILLS STANLEY ROAD, NORTHWOOD HILLS WAVERLEY GARDENS, NORTHWOOD HILLS WINCHESTER ROAD, NORTHWOOD HILLS WINCHESTER ROAD, NORTHWOOD HILLS VINDSOR CLOSE, NORTHWOOD HILLS YORK ROAD, NORTHWOOD HILLS

SCHEDULE 2 - Proposed double yellow lines

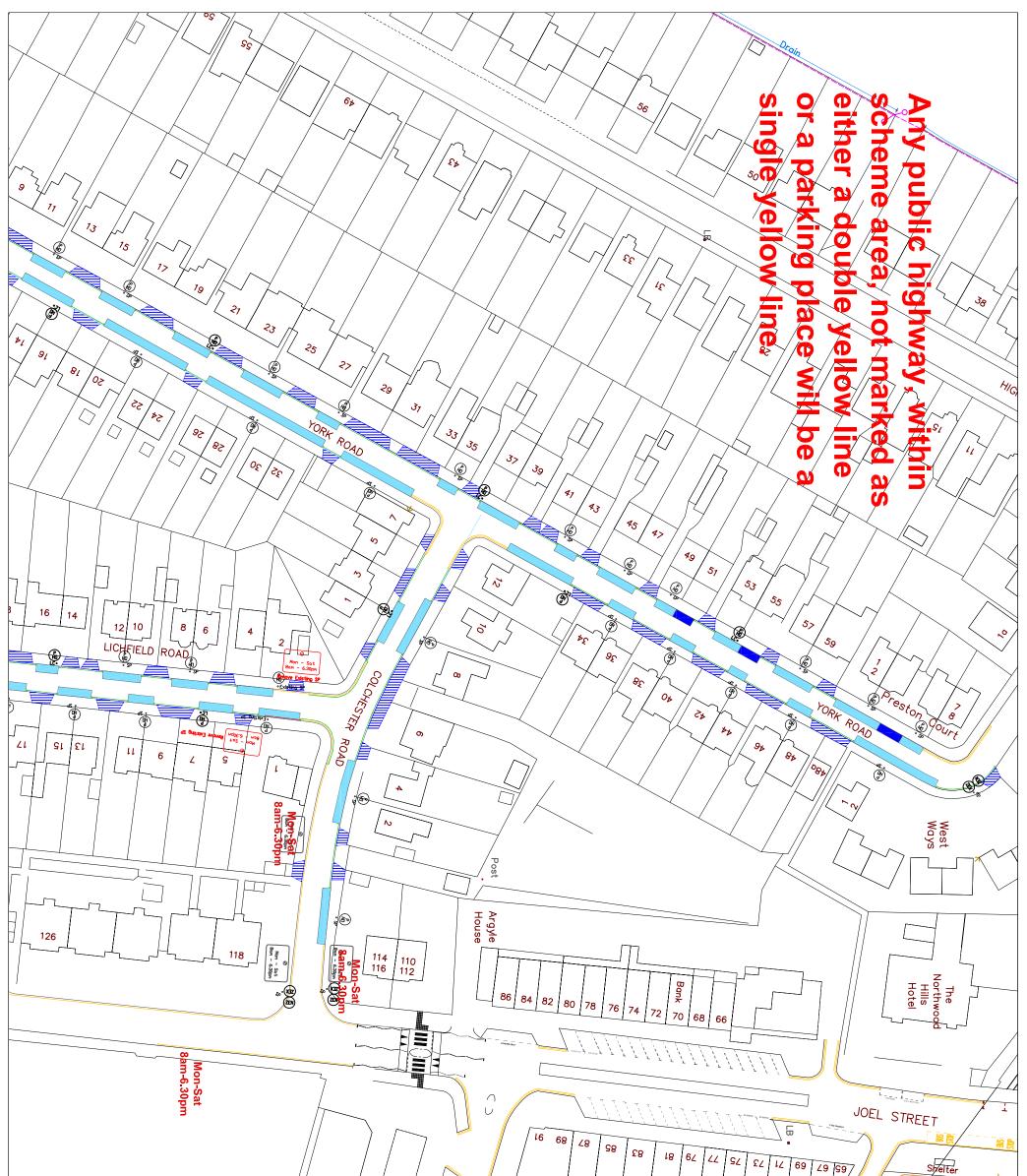
CHAMBERLAIN WAY, NORTHWOOD HILLS - At the junction with Tolcarne Drive. HARLYN DRIVE, NORTHWOOD HILLS - At the junction with Tolcarne Drive. HIGHLAND ROAD, NORTHWOOD HILLS - At the junction with Winchester Road. HILLSIDE CRESCENT, NORTHWOOD HILLS - At the junction with Stanley Road. HILLSIDE GARDENS, NORTHWOOD HILLS - On the southwest side, northwest of the junction with Stanley Road.

STATEMENT OF REASONS

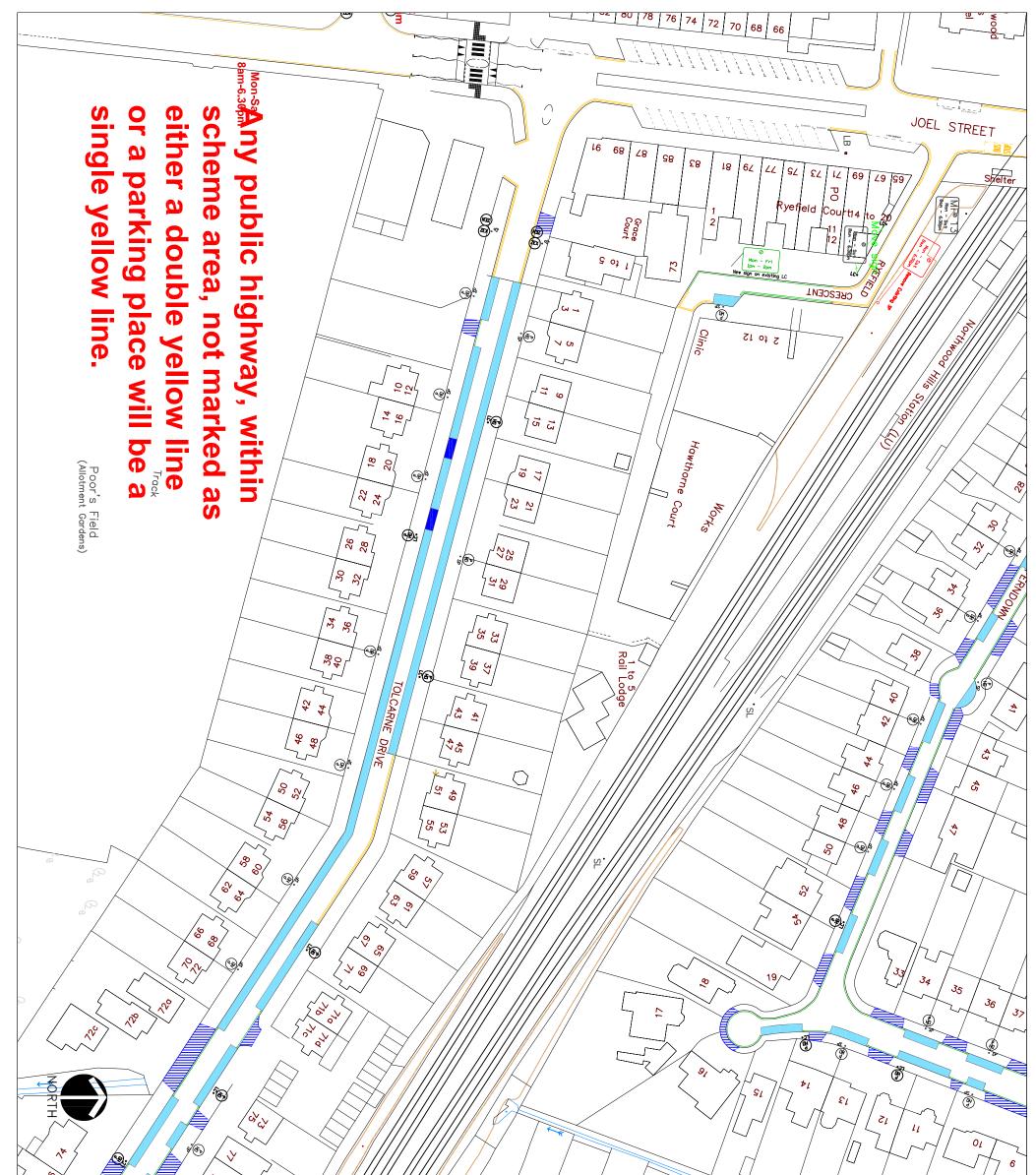
The proposed Northwood Hills Parking Management Scheme will prevent all day non-residential parking and promote road safety.



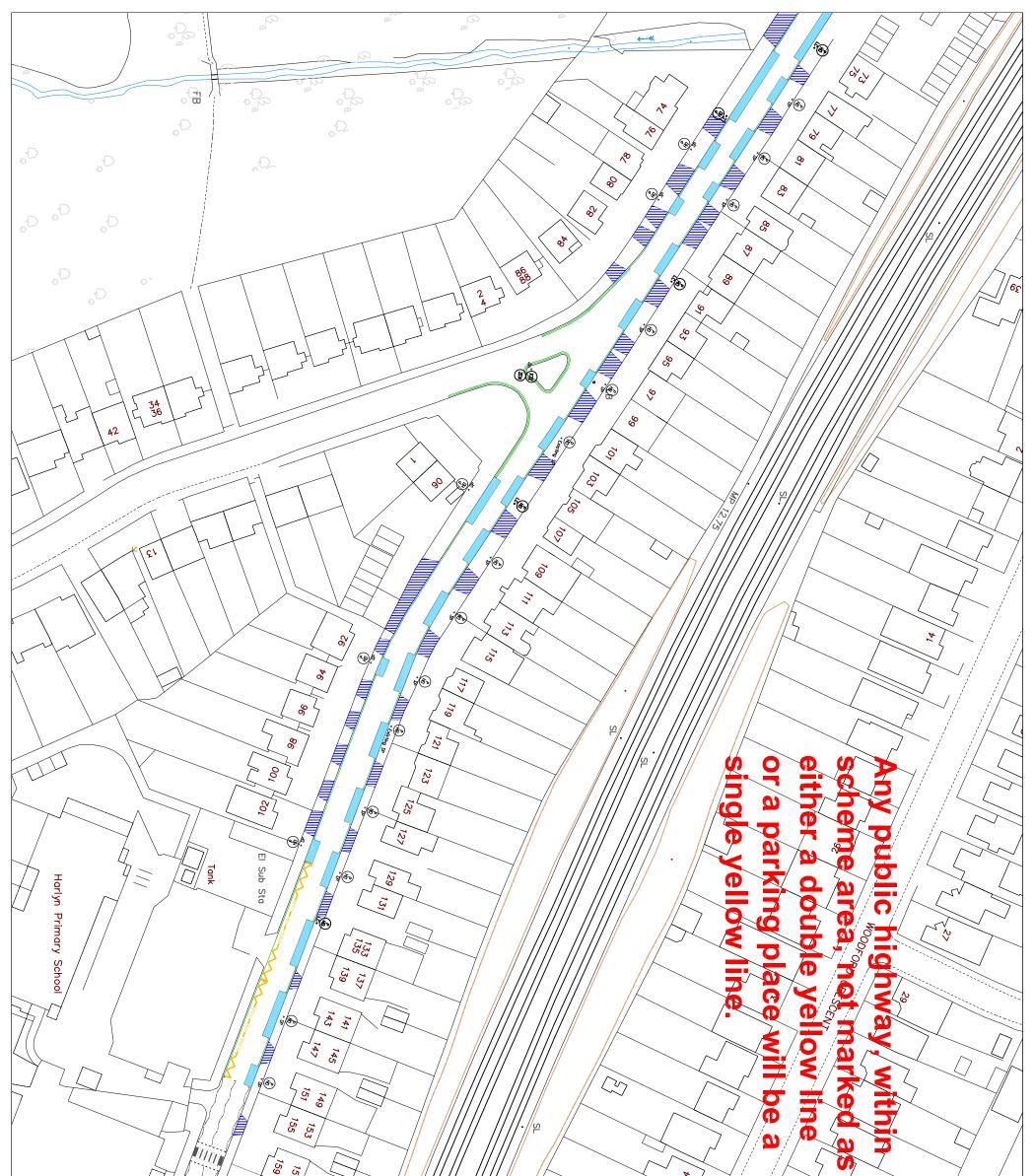
NORTH 154 50 50 50 50 50 50 50 50 50 50 50 50 50		
TRANSPORT & REPOLICIS RESULTS SERVICES RESULTS SERVICES RESULTS SERVICES Rescription         Description         1 of 2         Scale       Designed       Drawing No.         Scale       Designed       Drawing No.         Project No.       Drawing No.       Rev.	This map is based upon Ordnance Survey marterial with the pernission of Ordnance Survey Survey on behalf of the Controller of Her Majesty's Stationery Office © Crown ocyright Unauthorised reproduction infringes Crown copyright and may lead to prosecution or civil proceedings. London Borough of Hillingdon 100019283 ©2011	KEYImage: Signal StatusSignal Status



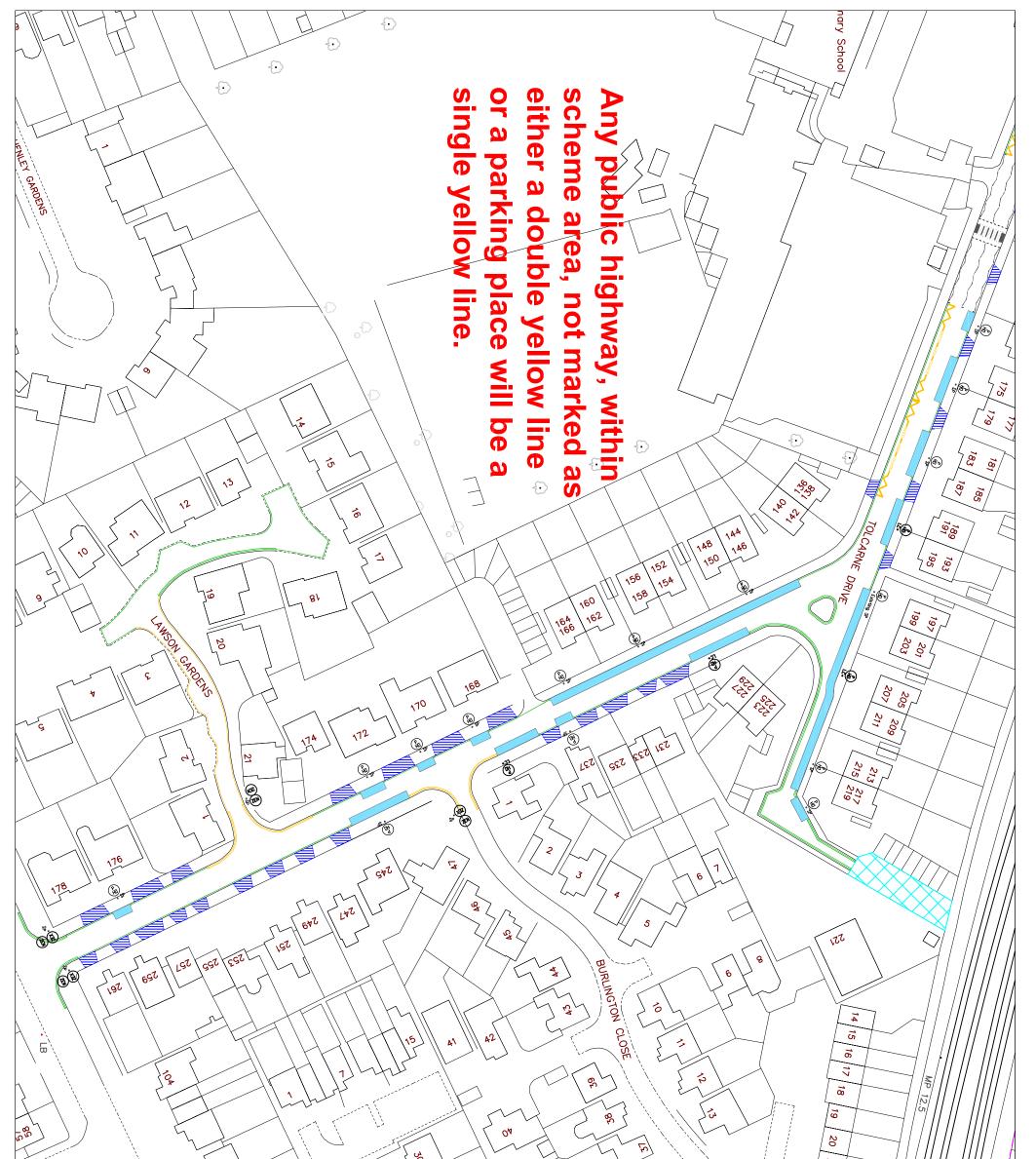
NORTH			B.* D.*	2 S	ot 1	2 7		/ Ipr	P - Fri - 2pn on existing LC	refield	PO Cour 11 12	ti 4 to	20	100 mm	MP2 TJ Mon - Sat Mon - Sat			 
oad / Winchester Road / ork Road	TRANSPORT & PROLECTS RESIDENTS SERVICES CMC CENTRE 3N/04, HIGH STREET, UXBRIDGE, UBB TUW Northwood Hills Parking Management Scheme Mon-Fri 1-2pm	 This map is based upon Ordnance Survey material with the permission of Ordnance Survey Survey on behalt of the Controller of Her Majesty's Stationery Office © Crown copyright. Unauthorised reproduction infringes Crown copyright and may lead to prosecution or civil proceedings. London Borough of Hillingdon 100019283 ©2011	EXTENT OF PRIVATE ROADS	PARKING BAYS ARE 2m WIDE UNLESS NOTED	THERWIS	(ZEN) ZONE ENTRY SIGN	MOTORCYCLES ONLY BAY SIGN	DB DISABLED PARKING	B B B B B B B B B B B B B B	Pay at meter — [	O PERMIT HOLDER ONLY SIGN	CROSSOVER	DISABLED BAY		PAY & DISPLAY BAY	PAY AND DISPLAY AND PERMIT HOLDERS	TING YELLOW LINE & TE SINGLE YELLOW LINE & TE DOUBLE YELLOW LINE & T	



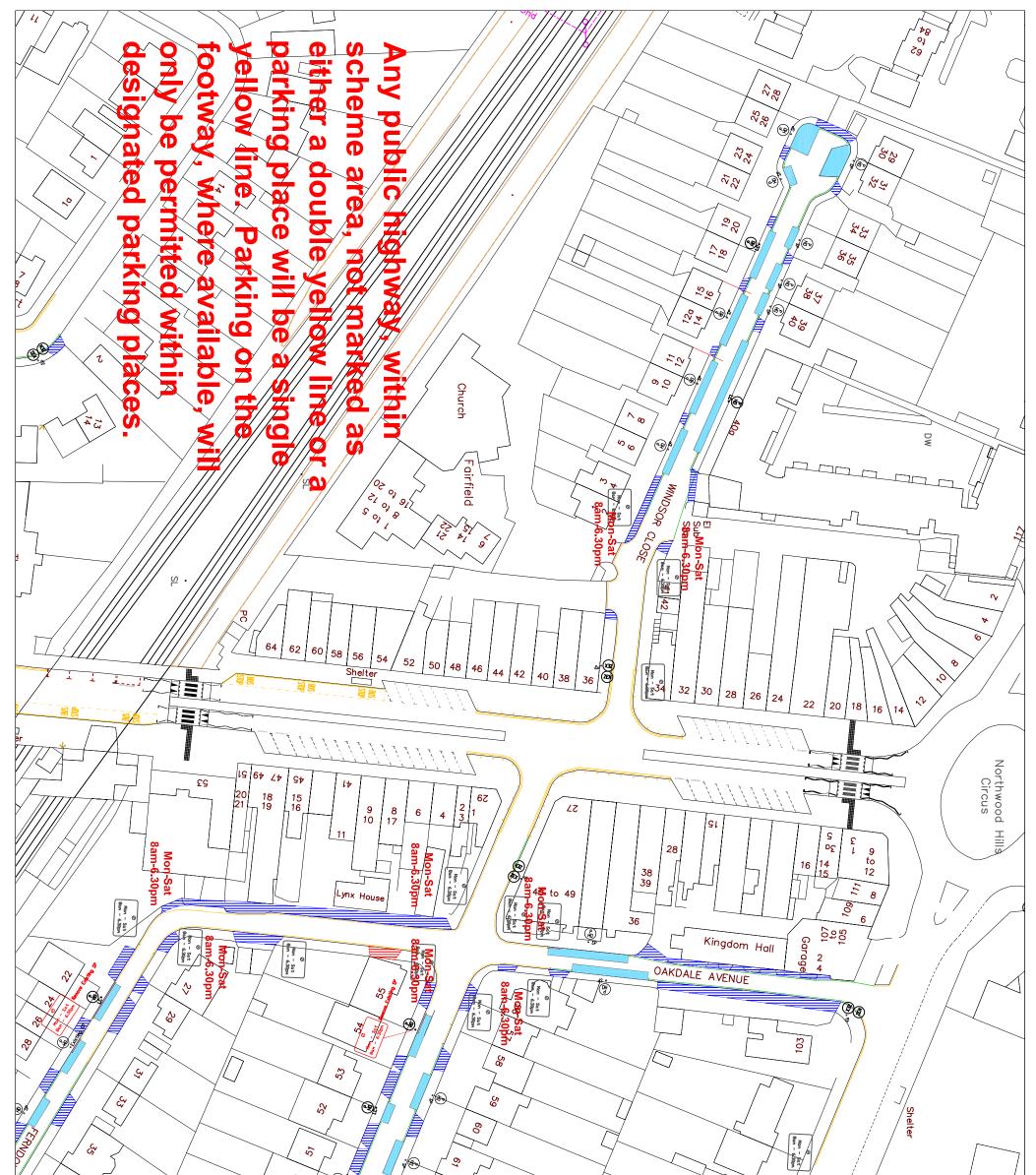
~/ & /	1	<sup>(9),8</sup>		** **				42	/~ ,	A		$\int$													
	Project No.	Scale	Ryefield Tolcarne	Northwood Hills Parking Manage Mon-Fri 1-2pm	CIMC CENTRE		This may material Survey c Majesty Unautho copyrigh copyrigh condon 1			-		_	(TEN)	B	8 (*	7) 72 7	1	0						DVLT SVLT	KEY
	D	Designed	ld Crescent ne Drive	ood Hills Management 1-2pm	TRANSPORT & RESIDENTS RE 3N/04, HIGH \$	HILLING	p is based upo I with the permi on behalf of th s Stationery Off srised reproducti prised reproducti t and may leac sceedings. Borough of Hilli		••	PARKING B UNLESS NO	PARKING PI 10m FROM ( DTHERWISE	EXIT	MOTORCYCLES	LOADING ONLY		PAY HERE - BUSINESS PI	ME	PERMIT HOLDER		LOADING BAY DISABLED BAY	, Ç,	PERMIT HOLDER	new double yeli Pay and display		
C	No.	Drawn	cent / e	ment Sc	TRANSPORT & PROJECTS RESIDENTS SERVICES 3N/04, HIGH STREET, UXBRIDGE,	GDON	This map is based upon Ordnance Survey material with the permission of Ordnance S. Survey on behalt of the Controller of Her Majesty's Stationery Office © Crown copyrig Unauthorised reproduction infringes Crown copyright and may lead to prosecution or civil proceedings. London Borough of Hillingdon 100019283 (		PRIVATE ROADS	BAYS ARE 2 NOTED	ACES AF	IGN	'S ONLY BAY	BAY	PARKING BAY	- DISPLAY TICK PERMIT HOLDER	I T	ET HO	ВАҮ	* ~		DER ONLY BAY		OW LINE	
	Rev.	1 of 3		heme	UB8 1UW		rce Survey here Survey here here here 83 ©2011		SC	2m WIDE	RE DISTANCED UNLESS		SIGN		SIGN	TICKET SIGN	Y TICKET SIGN	SIGN			ER ONLY BAY	łY	ine & terminal Permit Holders	80	



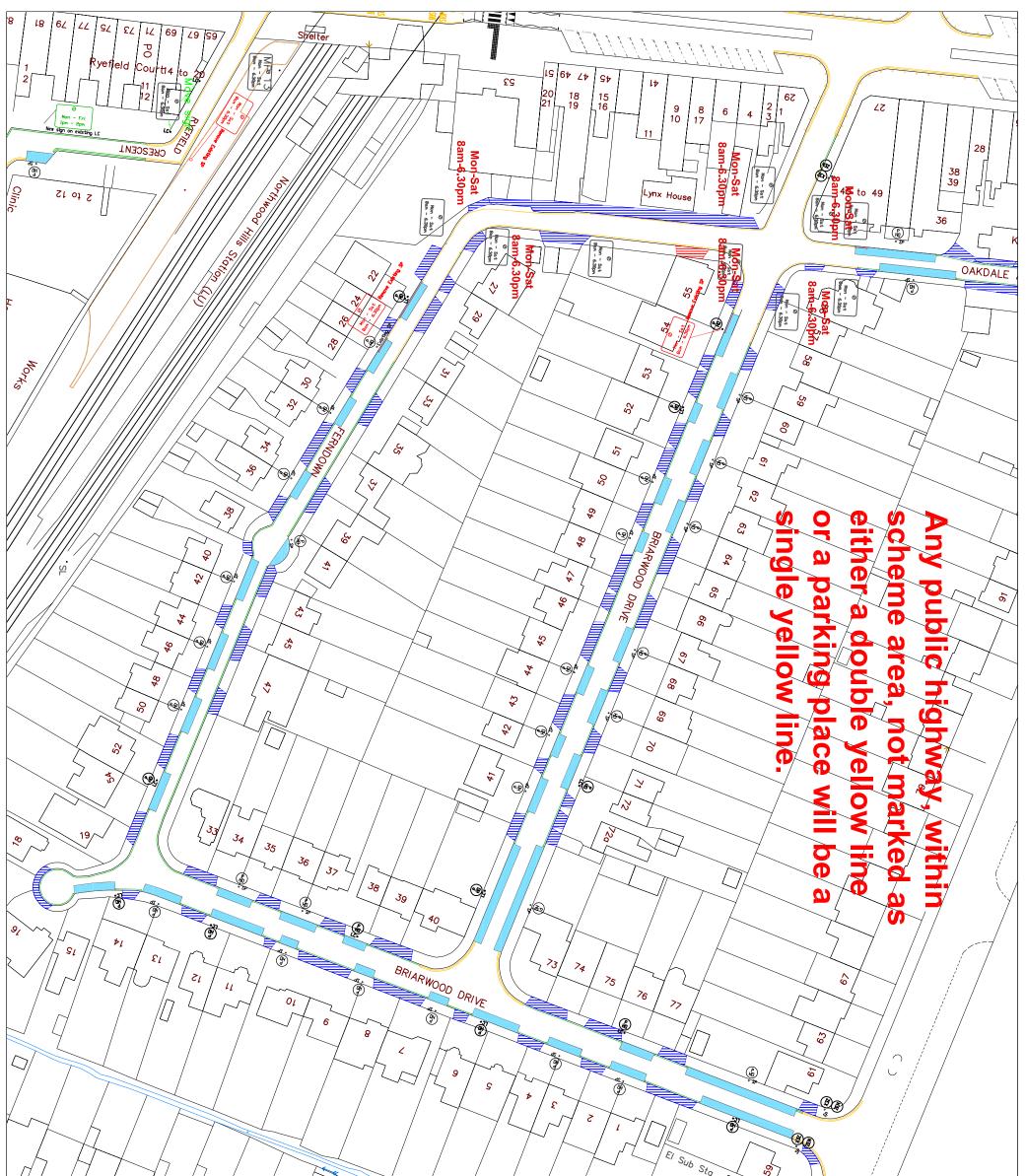
NORTH			i in	167																P	44
Project No. Drawing No. Rev.	Scale Designed Drawn Date	Tolcarne Drive	Northwood Hills Parking Management Scheme Mon-Fri 1-2pm	TRANSPORT & PROJECTS RESIDENTS SERVICES CINC CENTRE 3N/04, HIGH STREET, UXBRIDGE, UBB 1UW	HILLING DON	This map is based upon Ordnance Survey material with the permission of Ordnance Survey Survey on behalf of the Controller of Her Majesty's Stationery Office © Crown copyright. Unauthorised reproduction infringes Crown copyright and may lead to prosecution or civil proceedings. London Borrough of Hillingdon 100019283 ©2011	EXTENT OF PRIVATE ROADS	1 UTHERWISE STATED PARKING BAYS ARE 2m WIDE UNLESS NOTED	ZEX) ZONE EXIT SIGN	MOTORCYCLES ONLY BAY SICN	LOADING ONLY BAY SIGN	BP BUSINESS PERMIT HOLDER SIGN	PAY AT METER – DISPLAY TICKET SIGN	0 PERMIT OR TICKET HOLDER	CROSSOVER	DISABLED BAY	LOADING BAY	DISPLAY BAY	PAY .	SINGLE YELLOW LINE & .	



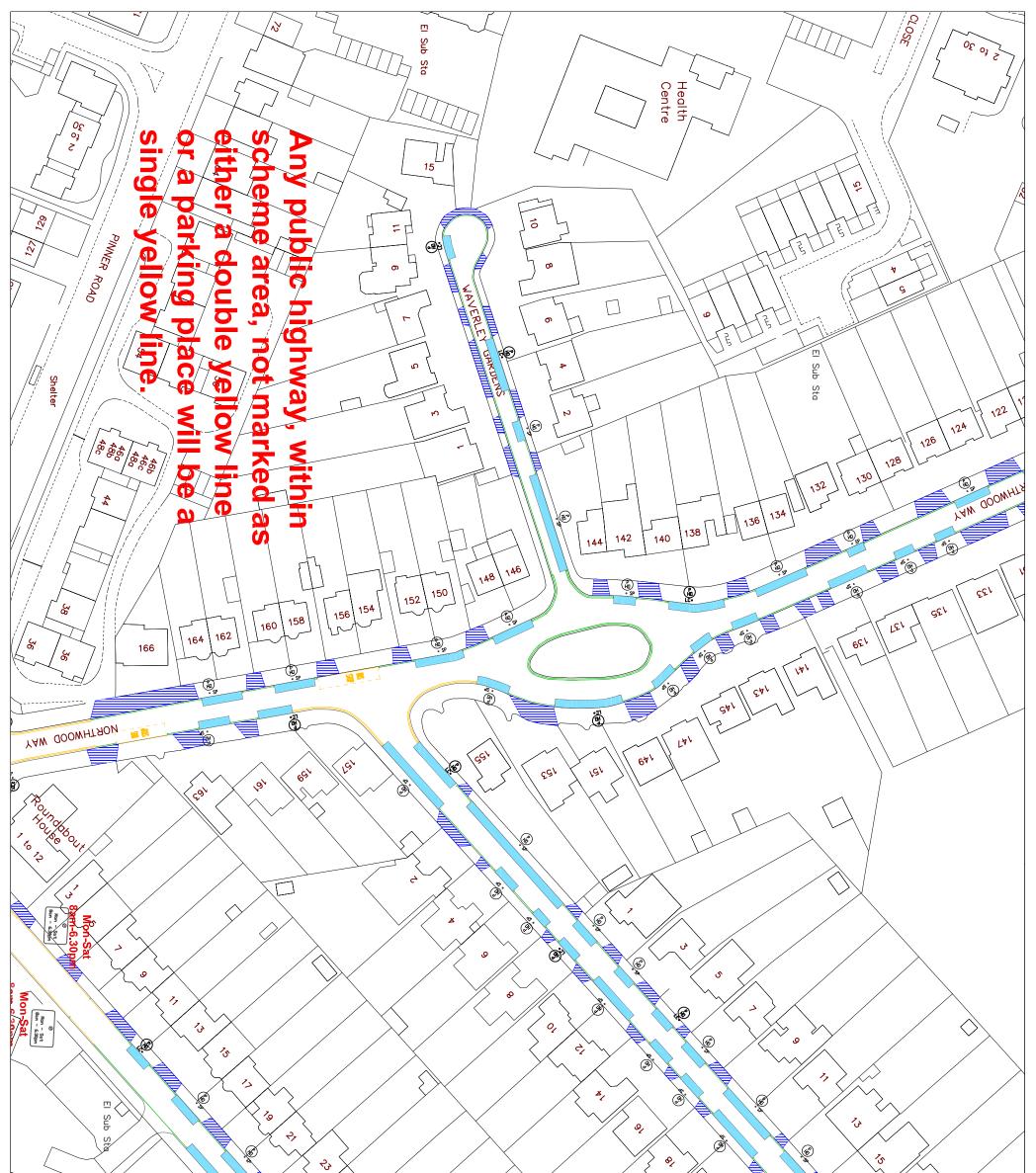
No Provide American Ameri American American Am American American A		CLOVELLY C	
Tolcarne Drive 3 of 3 Scale Designed Drawn Date Project No. Drawing No. Rev.	TRANSPORT & PROJECTS RESUBLITS SERVICES CIVIC CENTRE 3N/04, HIGH STREET, UXBRIDGE, UBB 1UW Northwood Hills Parking Management Scheme Mon-Fri 1-2pm	This map is based upon Ordnance Survey material with the permission of Ordnance Survey Survey on behalf of the Controller of Her Majesty's Stationery Office © Crown copyright. Unauthorised reproduction infringes Crown copyright and may lead to prosecution or civil proceedings. London Borough of Hillingdon 100019283 ©2011	KEY         Par       REXISTING YELLOW LINE         NEW SINGLE YELLOW LINE & TERMINAL PAY AND DISPLAY AND PERMIT HOLDERS PERMIT HOLDER ONLY BAY         PAY & DISPLAY BAY         PERMIT HOLDER ONLY BAY         DISABLED BAY         PERMIT HOLDER ONLY SIGN         PERMIT HOLDER ONLY SIGN         PERMIT HOLDER ONLY SIGN         PAY AT METER - DISPLAY TICKET SIGN         PAY HERE - DISPLAY TICKET SIGN         PAY HERE - DISPLAY TICKET SIGN         DISABLED PARKING BAY SIGN         DISABLED PARKING PLACES ARE DISTANCED         DIM ESS NUTED         PARKING PLACES NULESS         DIM ESS NUTED         PARKING BAYS ARE 2m VIDE         UNLESS NUTED         PARKING PLACES NEE 2m VIDE <tr< th=""></tr<>



NORAL So					\$ BRIAR	22 22 23					H		- /			/		
Project No.	9	Briarwood Drive / Oakdale Aven Windsor Close	Northwood Hills Parking Management Mon-Fri 1-2pm	TRANSPORT RESIDENTS CIVIC CENTRE 3N/04, HIGH	This map is based upon Ordnance Survey material with the permission of Ordnance S Survey on behalf of the Cantraller of Her Majesty's Stationery Office ® Crown copyright and may lead to prosecution or civil proceedings. London Borough of Hillingdon 100019283	EXTENT OF	PARKING B UNLESS ND	ZONE EXI PARKING	MOTOF	DB DISABLED P	(PH) PAY HERE ( BP) BUSINESS F	Permit or tic Pay at meter	HOL	MOTORCYCLE	Loading Bay Disabled Bay	PAY & DISPLAY BUSINESS, PERN	PAY AND DISPLAY	-
Prowing No.	d Drawn Date	ve / Ferndown nue / e	s ement Scheme	TRANSPORT & PROJECTS RESIDENTS SERVICES 3N/04, HIGH STREET, UXBRIDGE, UBB 1UW	ed upon Ordnance Survey o permission of Ordnance Survey f of the Controller of Her ery Office © Crown copyright. roduction infringes Crown roduction infringes Crown or Hillingdon 1000119283 ©2011	PRIVATE ROADS	AYS ARE 20 ITED	E C S	ES ONLY BAY SIGN	ONLY BAY SIGN	– DISPLAY TICKET SIGN PERMIT HOLDER SIGN	ticket holder Fer – Display Ticket sign	DER ON	BAY	BAY BAY	iplay bay Permit Holder only bay	d display and permit holders Holder only bay	LINE OW LINE & T



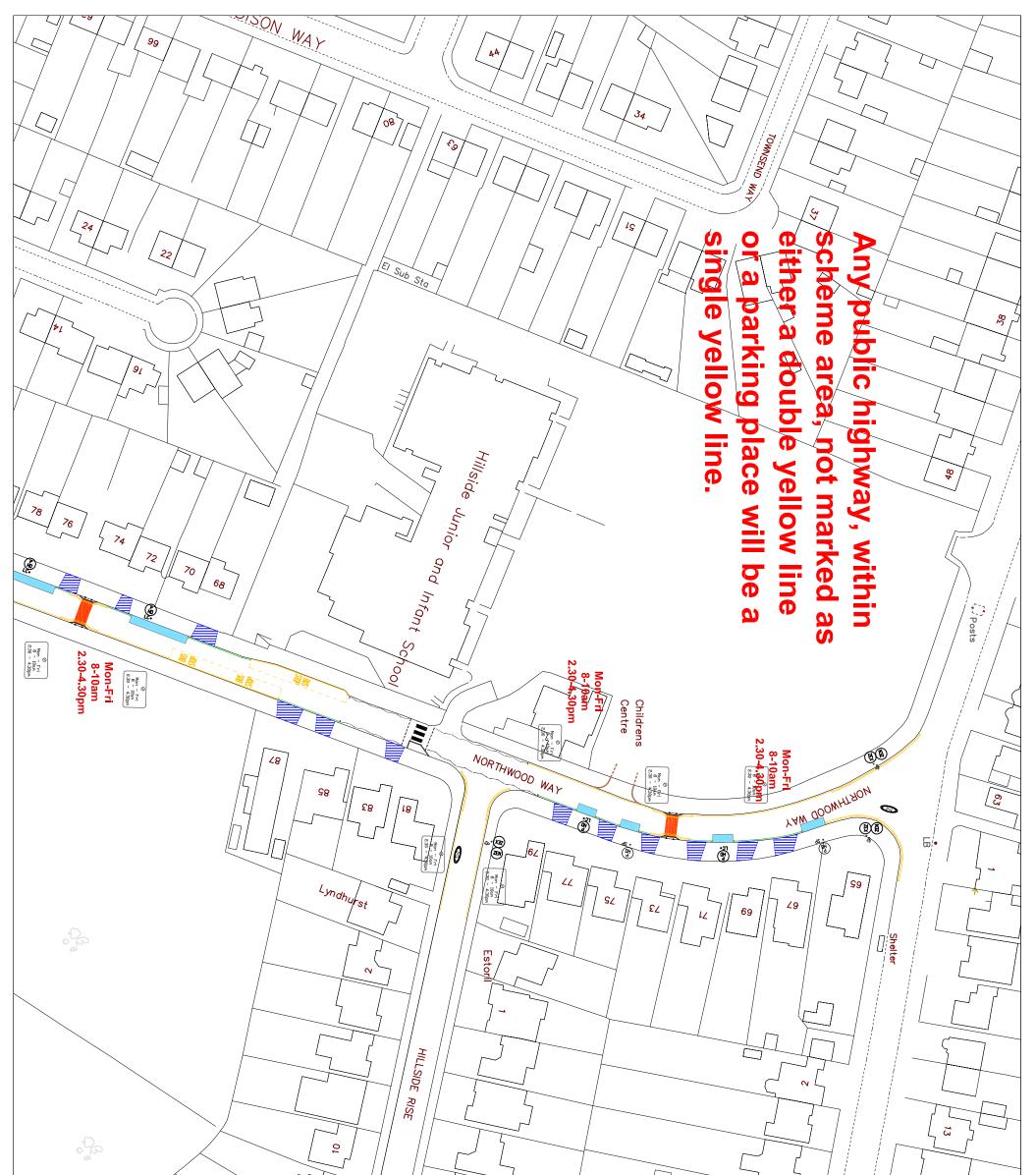
NORTH					
Project No.	Dakdale Avenue	Northwood Hills Parking Management Scheme Mon-Fri 1-2pm	CIVIC CENTRE 3N/04, HIGH STREET, UXBRIDGE, UBB 1UW	This map is based upon Ordnance Survey material with the permission of Ordnance Survey Survey on behalt of the Controller of Her Majesty's Stationery Office © Crown capyright. Unauthorised reproduction infringes Crown copyright and may lead to prosecution or civil proceedings. London Borough of Hillingdon 100019283 ©2011	KEY       EXISTING YELLOW LINE         Image: Second constraints       EXISTING YELLOW LINE & TERMINAL PAY AND DISPLAY AND PERMIT HOLDER ONLY BAY         PAY AND DISPLAY AND PERMIT HOLDER ONLY BAY         PAY & DISPLAY BAY         BUSINESS, PERMIT HOLDER ONLY BAY         CADDING BAY         DISABLED BAY         MOTORCYCLE BAY         PAY AT METER - DISPLAY TICKET SIGN         PAY HERE - DISPLAY TICKET SIGN         PAY HERE - DISPLAY TICKET SIGN         DISABLED PARKING BAY SIGN         DISABLED PARKING PLACES ARE DISTANCED         IOM FREM CORRUERS UNLESS         ONE EXIT SIGN         PARKING PLACES ARE DISTANCED         UNLESS NUTED         PARKING BAYS ARE 2m VIDE         EXTENT OF PRIVATE ROADS



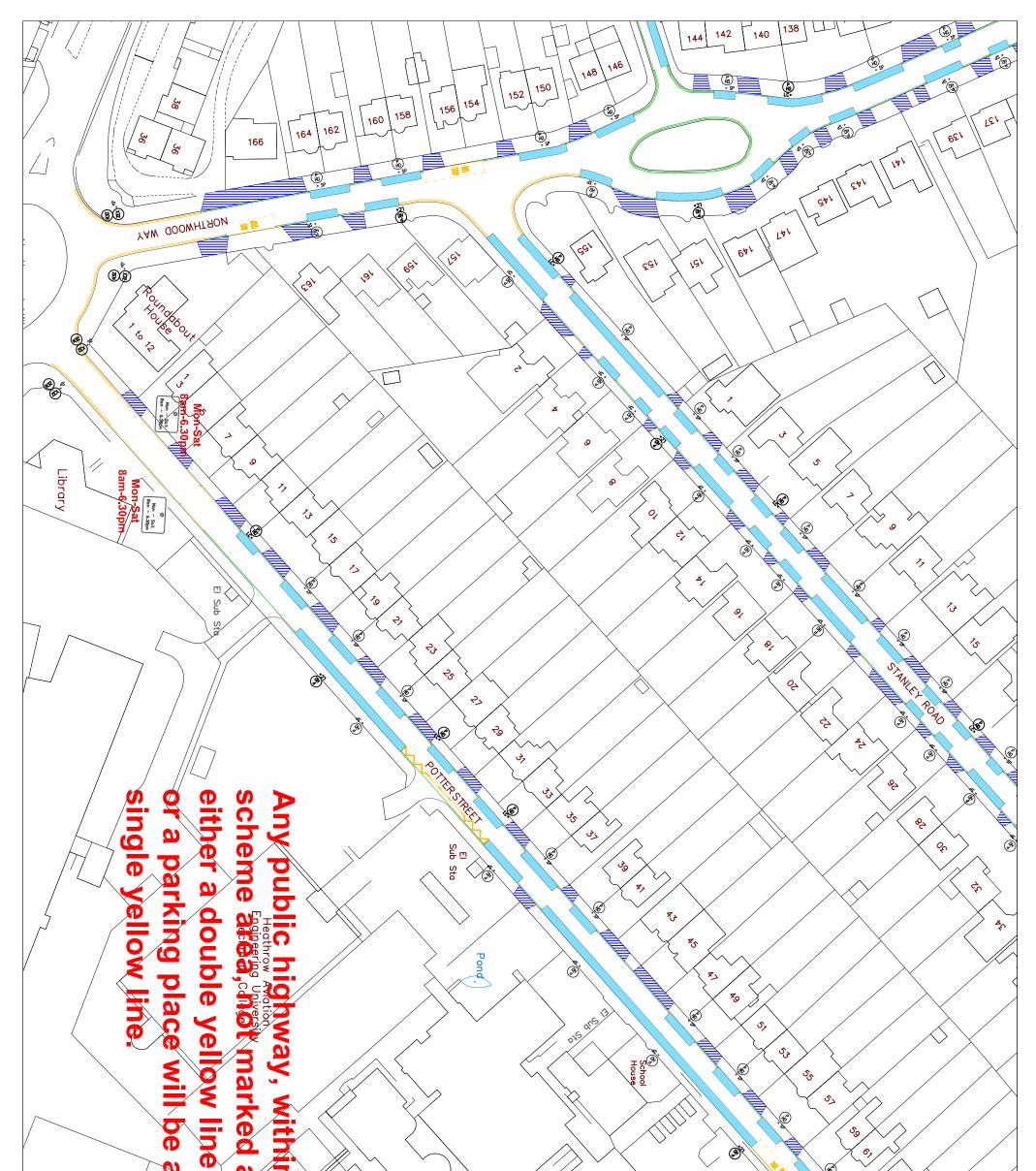
NORTH		Ē	\$*. *	J.					Q4			ANNES ROPU	S A A A A A A A A A A A A A A A A A A A		$\langle \rangle$
Project No. Proving No. Rev.	Scale Designed Drawn Date	Northwood Hills Parking Management Scheme Mon-Fri 1-2pm	TRANSPORT & PROJECTS RESIDENTS SERVICES CIVIC CENTRE 3N/04, HIGH STREET, UXBRIDGE, UBB 1UW	HILLING DON	This map is based upon Ordnance Survey material with the permission of Ordnance Survey Survey on behalf of the Controller of Her Majesty's Stationery Office © Crown copyright. Unauthorised reproduction infringes Crown copyright and may lead to prosecution or civil proceedings. London Borough of Hillingdon 100019283 ©2011	EXTENT OF PRIVATE ROADS	PARKING PLACES ARE DISTANCED import	ZEN ZONE ENTRY SIGN ZN ZONE ENTRY SIGN ZEX ZONE EXIT SIGN	disabled parking bay sign Loading only bay sign	HERE - DISPLAY TICKET SIGN	0 PERMIT HOLDER ONLY SIGN PERMIT OR TICKET HOLDER PAY AT METER - DISPLAY TICKET SIGN	<ul> <li>Motorcyc</li> <li>△ CRossove</li> </ul>	LOADING BAY DISABLED BAY	KEY EXISTING YELLOW LINE MUT NEW SINGLE YELLOW LINE & TERMINAL NEW DOUBLE YELLOW LINE & TERMINAL PAY AND DISPLAY AND PERMIT HOLDERS PERMIT HOLDER ONLY BAY PAY & DISPLAY BAY	



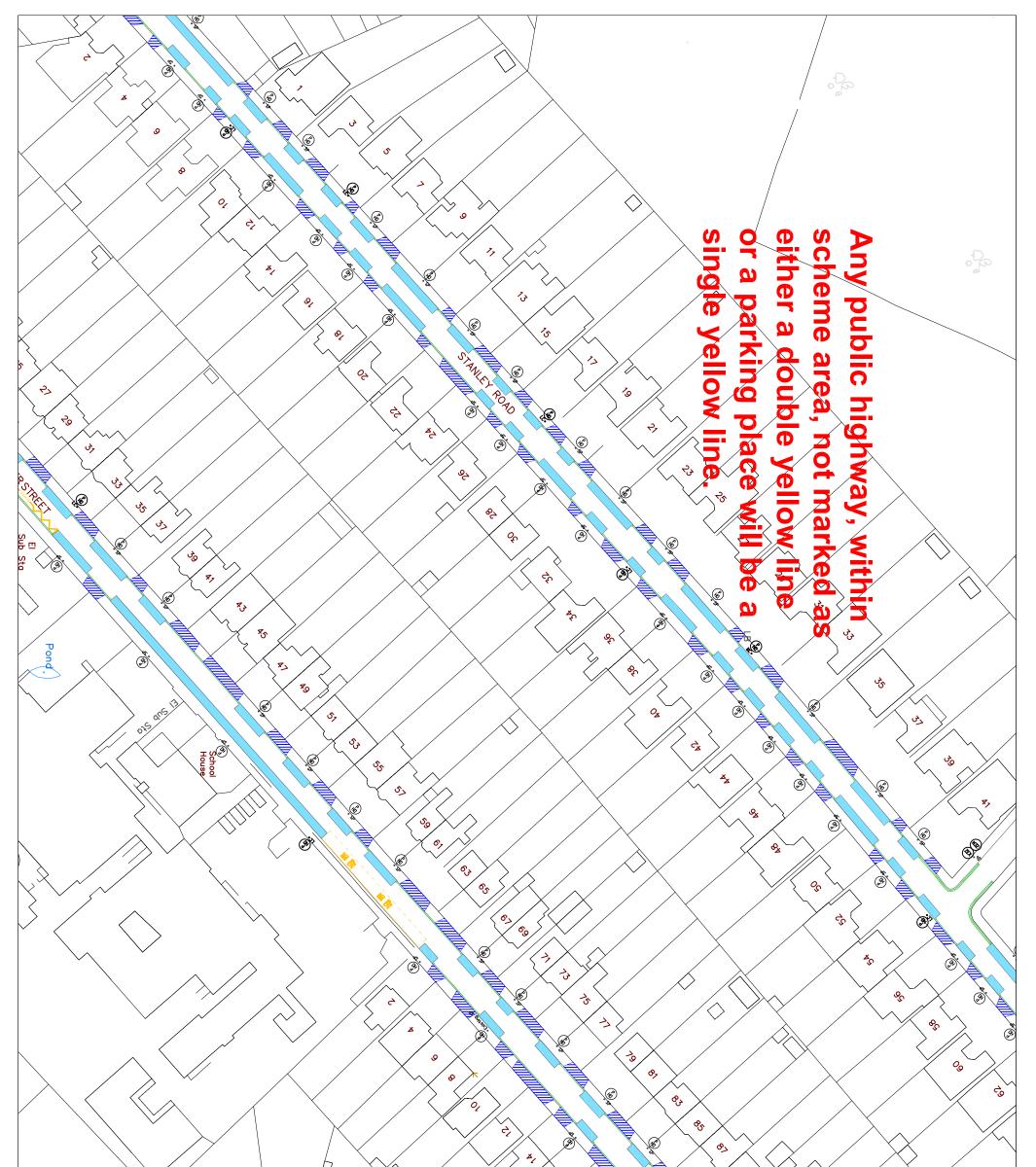
NORTH			Q 				22 A	e L	32 e	ty.						
Scale Designed Drawn Date Project No. Drawing No. Rev.	d Way	Northwood Hills Parking Management Scheme Mon-Fri 1-2pm	TRANSPORT & PROJECTS RESIDENTS SERVICES CIVIC CENTRE 3N/04, HIGH STREET, UXBRIDGE, UBB 1UW	This map is based upon Ordnance Survey material with the permission of Ordnance Survey Survey on behalf of the Controller of Her Majesty's Stationery Office © Crown copyright. Unauthorised reproduction infringes Crown copyright and may lead to prosecution or civil proceedings. London Borough of Hillingdon 100019283 ©2011	EXTENT OF PRIVATE ROADS	PARKING PLACES ARE DISTANCED Improved the from corners unless otherwise stated PARKING BAYS ARE 2m WIDE UNLESS NOTED	ZEN ZONE ENTRY SIGN ZEX ZONE EXIT SIGN	, BAL	)     Pay here  –  display t )     Business permit holdi	PAY AT METER - DISPLAY TIC	0 PH PERMIT HOLDER ONLY SIGN	CROSSOVER	DISABLED BAY	BUSINESS, PERMIT HOLDER ONLY BAY	and display and permit Ait Holder only bay	KEY smi new single yellow line & terminal mi new double yellow line & terminal



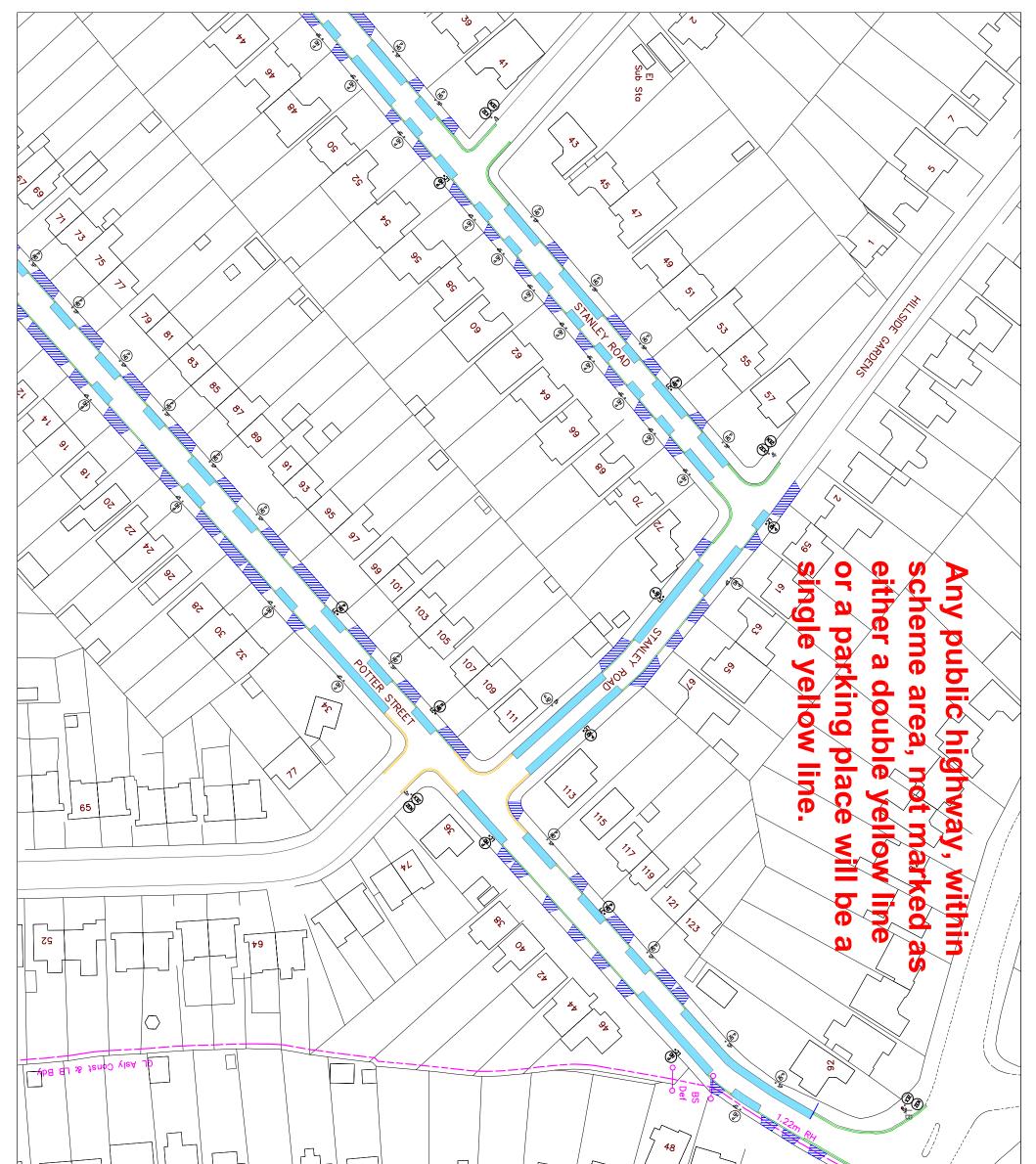
NORTH					
Northwood Way Scale Project No. Designed Drawing No. Drawing No. Project No. Drawing No. Rev.	HHILLINGDON TRANSPORT & PROJECTS RESIDENTS SERVICES GIVE CENTRE 3N/04, HIGH STREET, UXBRIDGE, UBB 1UW Northwood Hills Parking Management Scheme Mon-Fri 1-2pm	This map is based upon Ordnance Survey material with the permission of Ordnance Survey Survey on behalf of the Controller of Her Majesty's Stationery Office © Crown copyright Unauthorised reproduction infringes Grown copyright and may lead to prosecution or civil proceedings. London Borough of Hillingdon 100019283 ©2011	ZONE EXIT SIGN       Image: Constant of the product of th	PAY AT METER - DISPLAY TICKET SIGN (T) PAY HERE - DISPLAY TICKET SIGN (B) BUSINESS PERMIT HOLDER SIGN DB DISABLED PARKING BAY SIGN LOADING ONLY BAY SIGN MOTORCYCLES ONLY BAY SIGN ZONE ENTRY SIGN	Ting yellow line Single yellow line & term Double yellow line & term And Display and Permit Ho Mit Holder only Bay & Display Bay Ness, Permit Holder only e Iness, Permit Holder only e Bled Bay Bled Bay Scover Scover Mit Holder only Sign Mit or Ticket Holder



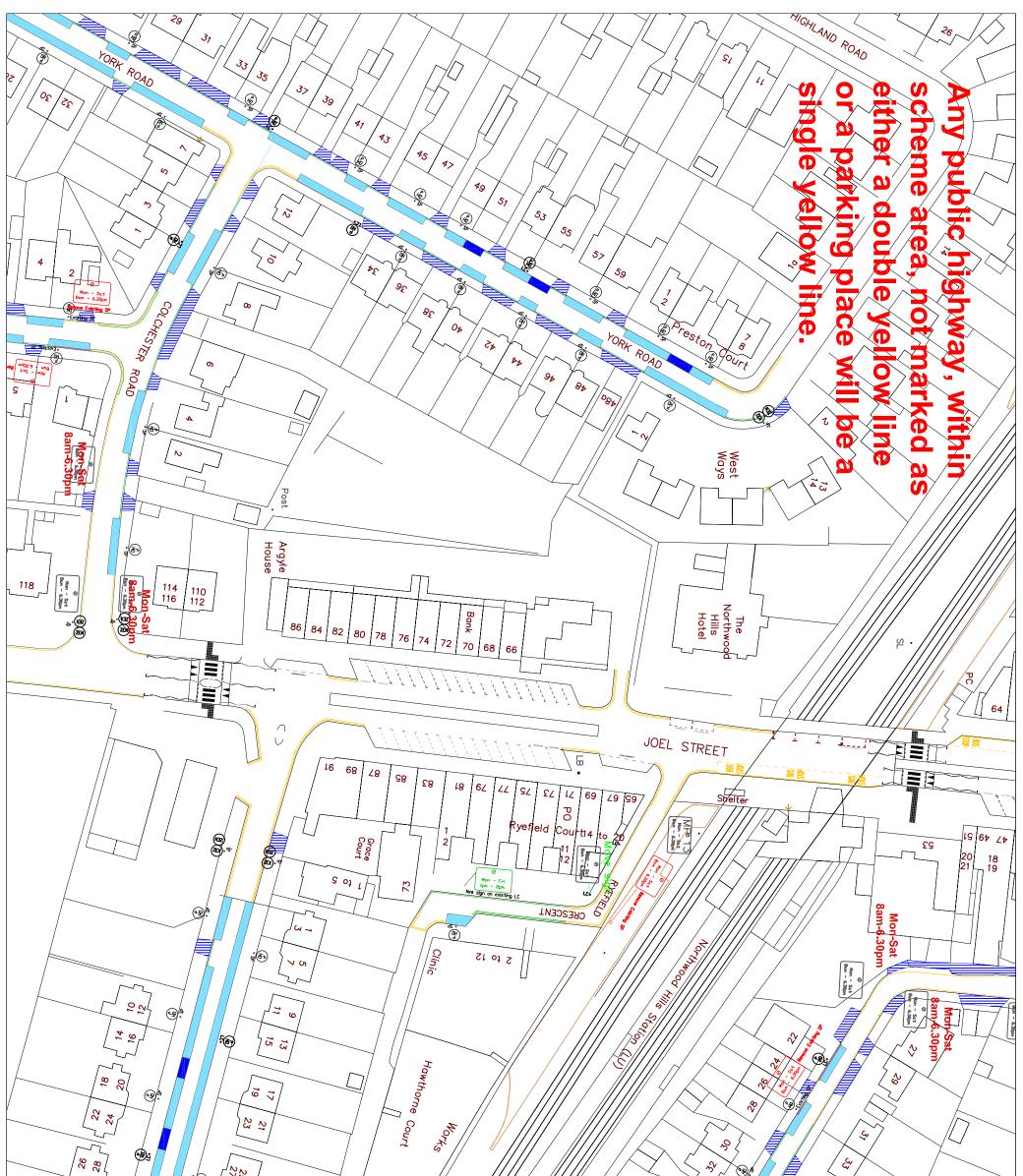
NORTH						Sport: Centre								<u>`</u>						(°)	\$ \$ }	61 61	50 / 10 / 10 / 10 / 10 / 10 / 10 / 10 /	
Project No.	Scale Designed Drawn Date	1 of 3	Potter Street / Stanley Road	Northwood Hills Parking Management Scheme Mon-Fri 1-2pm	TRANSPORT & PROJECTS RESIDENTS SERVICES CMC CENTRE 3N/04, HIGH STREET, UXBRIDGE, UBB 1UW	HILLING DON	This map is based upon Ordnance Survey material with the pernission of Ordnance Survey Survey on behalf of the Controller of Her Majesty's Stationery Office © Crown copyright Unauthorised reproduction infringes Crown copyright and may lead to prosecution or civil proceedings. London Borough of Hillingdon 100019283 ©2011	EXTENT OF PRIVATE ROADS	E ST/ BAYS JOTED	ZONE EXI PARKING	ZONE ENTRY SIGN	ONIN BAY SIGN	DB DISABLED PARKING BAY SIGN	PAY HERE - DISPLAY TICK	_ PERMIT OR TICKET HOLDER PAY AT METER - DISPLAY TICKET SIGN	HOLDER ON	CROSSOVER	MOTORCYCLE BAY	LOADING BAY	BUSINESS, PERMIT HOLDER ONLY BAY	MIT HOLDER	PAY AND DISPLAY AND PERMIT HOLDERS	SINGLE YELLOW LINE & T	KEY EXISTING YELLOW LINE



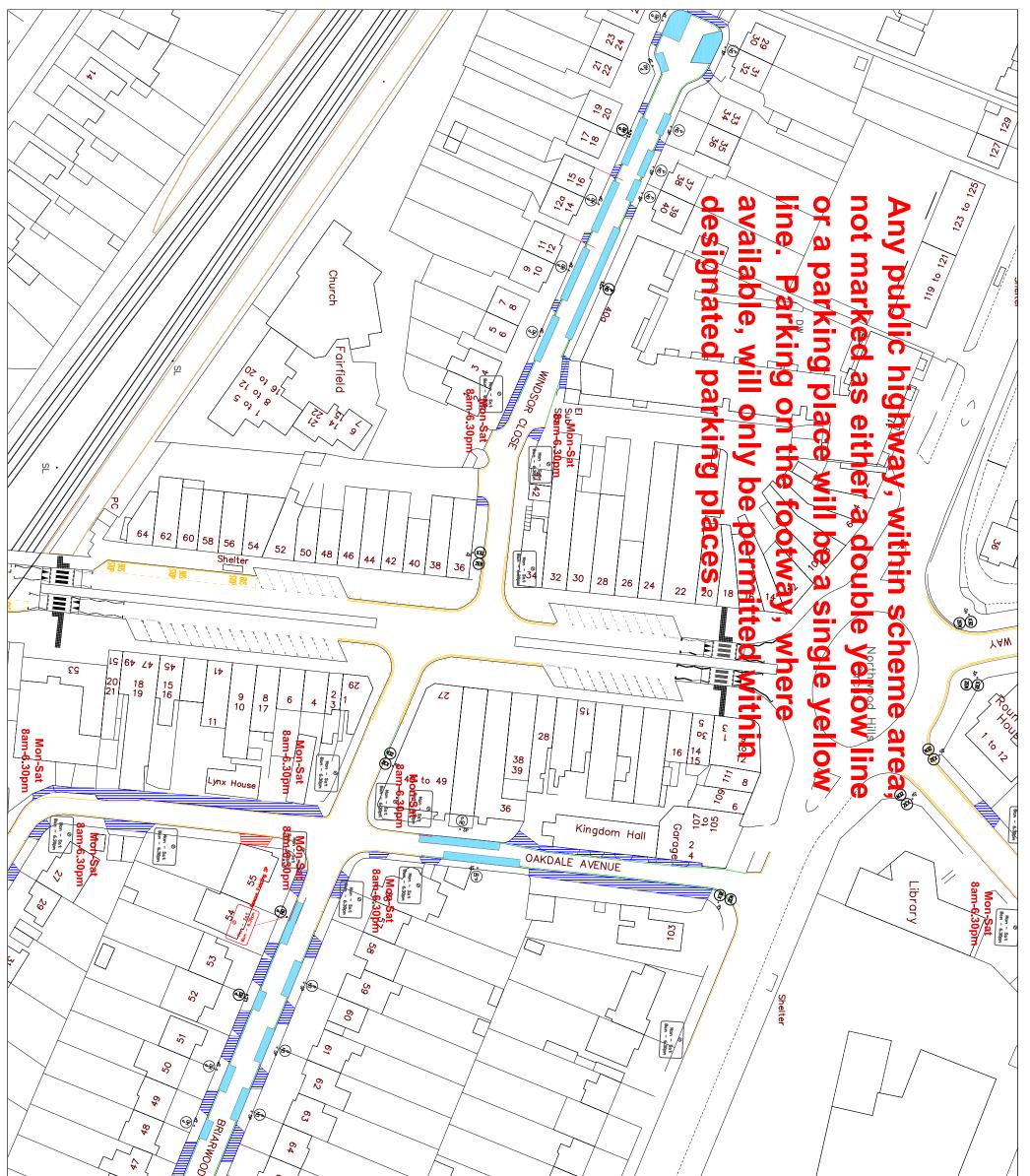
NORTH		
RESIDENTS SERVICES       RESIDENTS SERVICES       Northwood Hills       Parking Management Scheme       Mon-Fri 1-2pm	This map is based upon Ordnance Survey material with the permission of Ordnance Survey on behalf of the Controller of Her Majesty's Stationery Office @ Crown copyright. Unauthorised reproduction infringes Crown copyright and may lead to prosecution or civil proceedings. London Borough of Hillingdon 100019283 ©2011 ENAUGEDON INMAN TRANSPORT & PROJECTS RESIDENTS SERVICES	KEY         Image: Single Yellow Line         Image: Single Yellow Line & TERMINAL         Image: Single Yellow Line & TERMIT HOLDER ONLY BAY         Image: Single Permit Holder Sign         Image: Sign



		So So Rest
IFRANSPORT & PROJECTS RESIDENTS SERVICES CAVE CENTRE SW/04, HIGH STREET, LUBRIDOE, LIBB TUW         Northwood Hills Parking Management Scheme Mon-Fri 1-2pm         Description       Stanley Road       3 of 3         Scale       Drawing No.       Date         Project No.       Drawing No.       Rev.	his maintar indication in the second se	



NORTH SE	22 23 24 29 24 29 24 24 24 24 24 24 24 24 24 24		Solution of the second se
Mon-Fri 1-2pm Description Scale Project No. Project No	TRANSPORT & PROJECTS CIVIC CENTRE 3N/04, HICH STREET, UXBRIDGE, UBB 1UW Northwood Hills Parking Management Scheme	This map is based upon Ordnance Survey material with the permission of Ordnance Survey Survey on behalf of the Controller of Her Majesty's Stationery Office © Crown capyright. Unauthorised reproduction infringes Crown copyright and may lead to prosecution or civil proceedings. London Borough of Hillingdon 100019283 ©2011	KEY EXISTING YELLOW LINE WEW SINGLE YELLOW LINE & TERMINAL NEW DOUBLE YELLOW LINE & TERMINAL PAY AND DISPLAY AND PERMIT HOLDER ONLY BAY PAY & DISPLAY BAY BUSINESS, PERMIT HOLDER ONLY BAY CROSSOVER PAY AT METER - DISPLAY TICKET SIGN PERMIT OR TICKET HOLDER PAY HERE - DISPLAY TICKET SIGN BUSINESS PERMIT HOLDER SIGN DISABLED PARKING BAY SIGN MOTORCYCLES ONLY BAY SIGN DISABLED PARKING BAY SIGN CONE ENTRY SIGN ZONE ENTRY SIGN ZONE ENTRY SIGN DISABLED PARKING DISTANCED ITHERVISE STATED PARKING PLACES ARE DISTANCED THERVISE STATED PARKING BAYS ARE 2m VIDE EXTENT OF PRIVATE ROADS



NORTH St	DO DRIVE	67	\$5 \$6			6		PINNE				4					_		
Description           Description         2 of 2           Scale         Designed         Drawn         Date           Project No.         Drawing No.         Rev.         Rev.	Northwood Hills Parking Management Scheme Mon-Fri 1-2pm	TRANSPORT & PROJECTS RESIDENTS SERVICES CINC CENTRE 3N/04, HIGH STREET, UXBRIDGE, UBB 1UW	HILLING DON	This map is based upon Ordnance Survey material with the pernission of Ordnance Survey Survey on behalf of the Controller of Her Majesty's Stationery Office © Crown copyright. Unauthorised reproduction infringes Crown copyright and may lead to prosecution or civil proceedings. London Borough of Hillingdon 100019283 ©2011	EXTENT OF PRIVATE ROADS	PARKING BAYS ARE 2m WIDE	IN SIGN	MOTORCYCLES ONLY	DB DISABLED PARKING BAY SIGN LB LOADING ONLY BAY SIGN	iness permit holder sig	PAY AT METER - DISPLAY TICKET SIGN	ж П О	CROSSOVER	DISABLED BAY	BUSINESS, PERMIT HOLDER ONLY BAY	DISPLAY BAY	PAY AND DISPLAY AND PERMIT HOLDERS	gle yeli Jble yei	KEY EXISTING YELLOW LINE