LONDON BOROUGH OF HILLINGDON THE HILLINGDON (WAITING AND LOADING RESTRICTION) (CONSOLIDATION) ORDER 1994 (AMENDMENT) ORDER 2018 THE HILLINGDON (PROHIBITION OF STOPPING OUTSIDE SCHOOLS) TRAFFIC ORDER 2018 THE HILLINGDON (20 MPH SPEED LIMIT) TRAFFIC ORDER 2018 THE HILLINGDON (HILLINGDON HOSPITAL) (RESIDENTS ZONE HH)(ON STREET PARKING PLACES) (CONSOLIDATION) ORDER 2017 (AMENDMENT) ORDER 2018 SECTION 23 OF THE ROAD TRAFFIC REGULATION ACT 1984 SECTION 90 OF THE HIGHWAYS ACT 1980

Hillingdon Council gives notice that it proposes to make these Orders which will:

1. Amend existing and propose new no stopping School Keep Clear markings operational 'Monday to Friday 8am to 10am and 2.30pm to 4.30pm' in sections of various roads as set out in the schedule to this notice below.

Revise the previous proposal adverted on the 20<sup>th</sup> June 2018 to introduce 'Monday to Friday 9am to 5pm' waiting restrictions in part of Pield Heath Avenue, Hillingdon. It is proposed to introduce waiting restrictions between the junction with Pield Heath Road to outside No. 5 Pield Heath Avenue on the southwest side and outside No. 8 Pield Heath Avenue on the northeast side.
 Introduce a 20mph speed limit zone on Violet Avenue, Hillingdon between the junctions with Apple Tree Avenue and Colham Green Road with raised road tables with a height of 75mm and 1:20 gradient ramps on each approach at the following locations:

i) Outside No. 93 Violet Avenue, Hillingdon

ii) At the junction with Violet Avenue and Myrtle Close, Hillingdon

iii) At the junction with Violet Avenue and Heather Close, Hillingdon

iv) Outside Nos. 30 and 32 Violet Avenue, Hillingdon

4. Introduce a 20mph speed limit zone encompassing the following sections of road near Highfield Primary School:

i) Mayfield Close, Hillingdon

ii) Charville Lane West, Hillingdon between the junction with Parkfield Avenue to northeastern extend of the adopted highway outside Highfield Primary School.

iii) The Dingle, Hillingdon on the section of road adjacent to Nos. 43 and No. 45 The Dingle.

5. Install a raised zebra crossing on Charville Lane West, Hillingdon southwest of the junction with The Dingle with a height of 75mm and 1:20 gradient ramps on each approach.

6. Install raised road tables in Queens Walk, Ruislip with a height of 75mm and 1:20 gradient ramps on each approach at the following locations:

i) At the existing road build out, northwest of the junction with Victoria Road, Ruislip

ii) Outside No. 34 Queens Walk, Ruislip

7. Install a raised zebra crossing on Queens Walk, Ruislip near the junction with Jubilee Drive with a height of 75mm and 1:20 gradient ramps on each approach.

8. Covert a short section of single yellow line in the narrowing approach to the proposed zebra crossing in Queen Walk, Ruislip to operate 'Monday to Friday 8am to 5pm'

**9.** Install a zebra crossing on Royal Lane, Hillingdon north of the junction with Bryony Close, remove the existing Zone HH permit holder parking place outside No. 132 and 134 Royal Lane. Copies of the notice of proposals, proposed Orders together with full details, plans and the Council's statement of reasons for the proposals can be seen at Hayes End, Ickenham, Northwood Hills, Oak Farm South Ruislip and Yiewsley libraries and by appointment at, Civic Centre, Uxbridge during normal office hours until 1<sup>st</sup> August 2018. Further information can be obtained by telephoning Residents Services on 01895 250631. If you wish to comment on, or object to the proposals please write by 1<sup>st</sup> August 2018, stating grounds for objection and your home address to Transport & Projects, Residents Services, Civic Centre, Uxbridge, Middlesex UB8 1UW quoting reference 3N/04/11/07/18. Dated this the 11<sup>th</sup> day of July 2018.

JEAN PALMER,

Deputy Chief Executive & Corporate Director of Residents Services.

## SCHEDULE No stopping School Keep Clear markings operational 'Monday to Friday 8am to 10am and 2.30pm to 4.30pm'

HEWENS ROAD, HAYES (Hewens Primary School) - Install new School Keep Clear markings, 43.56 metres in length, opposite Nos. 13 to 21 Hewens Road.

NORWICH ROAD, NORTHWOOD (Haydon School) - Remove the existing School Keep Clear markings opposite Nos. 50 to 56 Norwich Road, install two new 25.56 metre School Keep Clear markings opposite Nos. 58 to 68 Norwich Road.

WILTSHIRE LANE, NORTHWOOD (Haydon School) - Remark the existing School Keep Clear markings opposite Nos. 85 to 97 Wiltshire Lane.

PENTLAND WAY, ICKENHAM (Pentland Field School) - Remove the existing School Keep Clear markings opposite Nos. 14 to 16 Pentland Way and replace with double yellow lines, install new 37.56 metre School Keep Clear markings and double yellow lines across the new school entrances.

TWEEDDALE GROVE, ICKENHAM (Growing Tree Nursery) - Formalise the existing School Keep Clear Markings outside the nursery entrance.

QUEENS WALK, RUISLIP (Deanesfield Primary School) - Shorten the existing School Keep Clear markings northwest of the junction with Jubilee Drive to facilitate the installation of a new raised zebra crossing.

ROYAL LANE, HILLINGDON (Meadow High School) - Shorten the existing School Keep Clear markings north of the junction with Bryony Close to facilitate the installation of a new zebra crossing.

## STATEMENT OF REASONS

The proposed additional waiting restrictions in Pield Heath Avenue are an amendment to the previously advertised waiting restrictions.

The proposed installation of new and amendments to existing School Keep Clear markings are intended to remove obstructive parking, assist with the free flow of traffic and promote road safety.

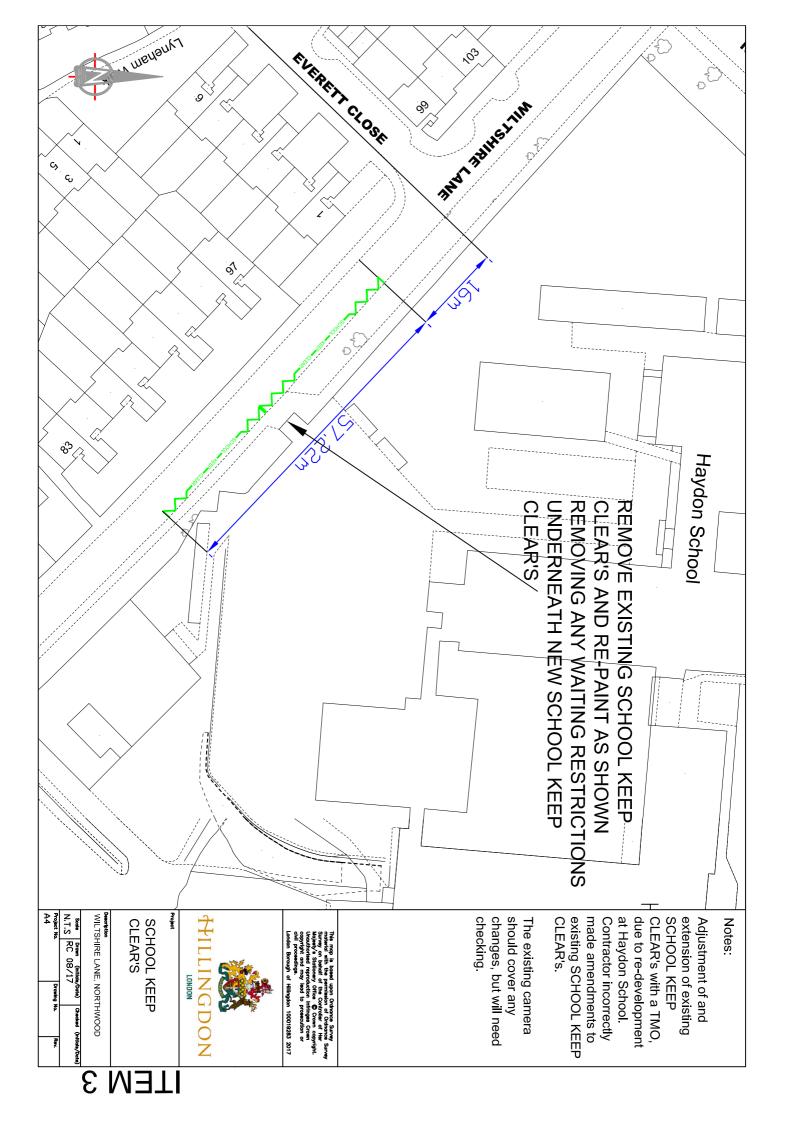
The proposed raised tables, reduction in speed limit and zebra crossings are intended to enhance road safety at various locations close to schools.

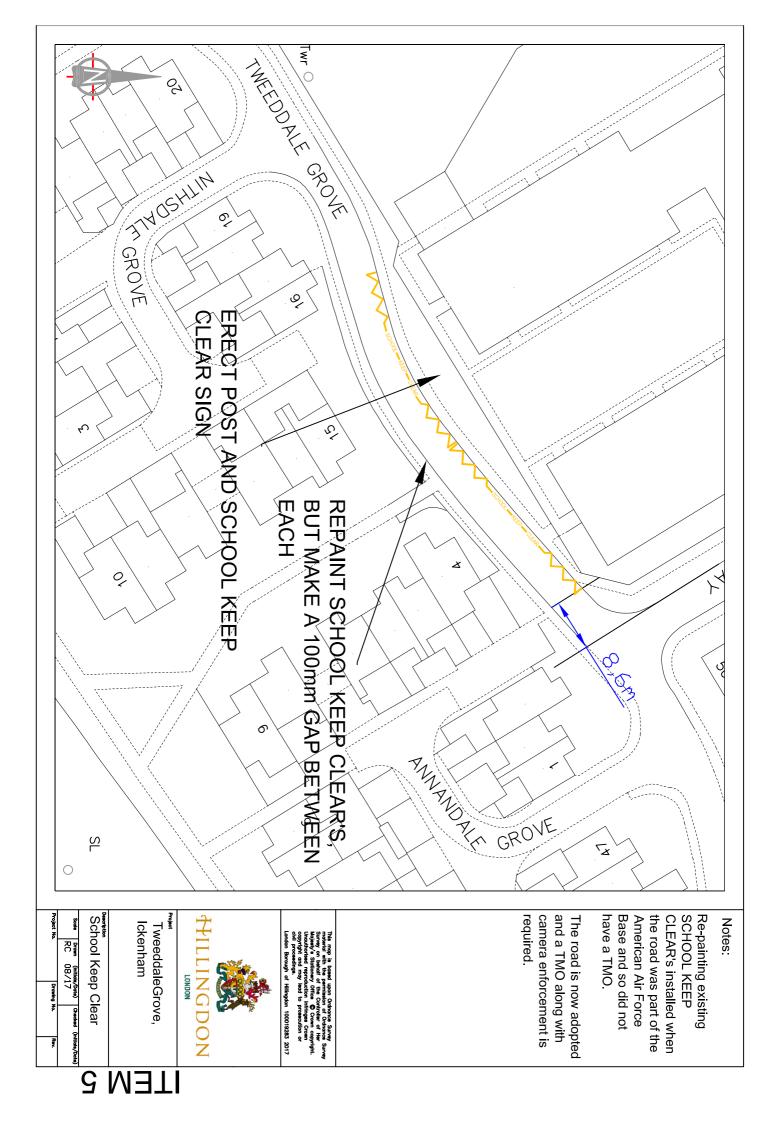


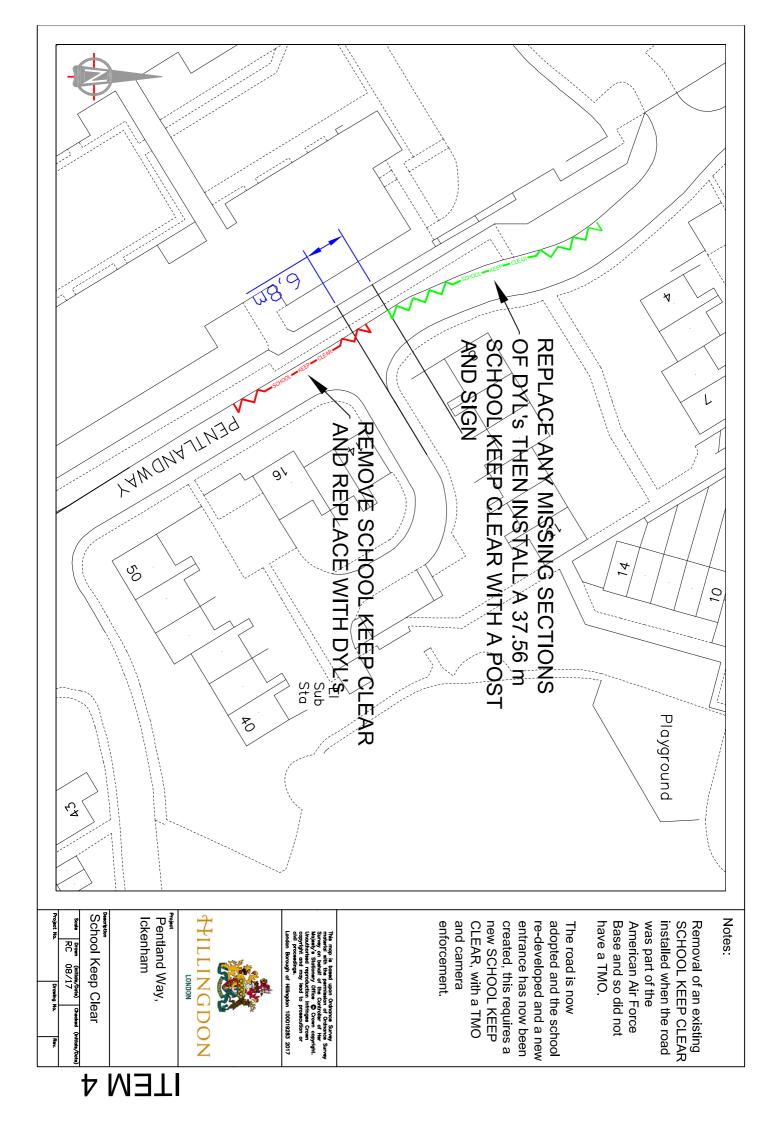
HILLINGDON LONDON

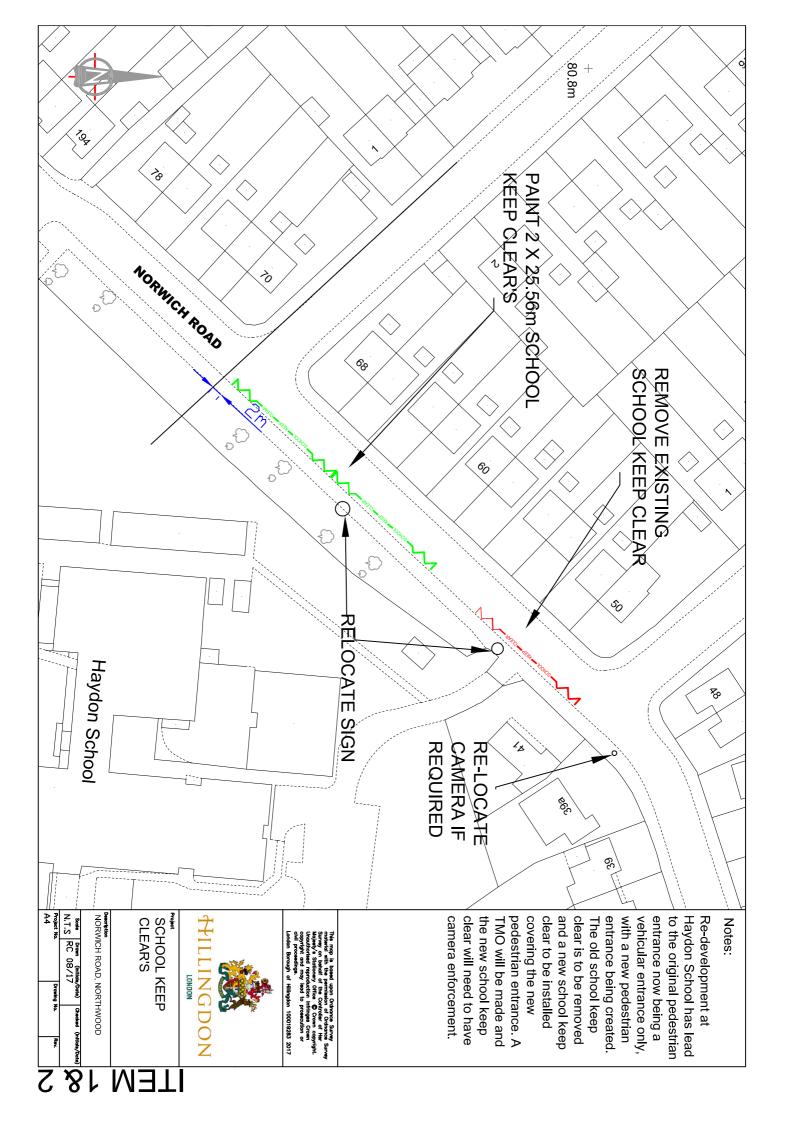
Pield Heath Avenue, Hillingdon Proposed revised waiting restrictions © Crown copyright. All rights reserved London Borough of Hillingdon Licence No. 2018

SCALE	1 : 800
DATE	26/06/2018
DRAWING No.	
DRAWN BY	

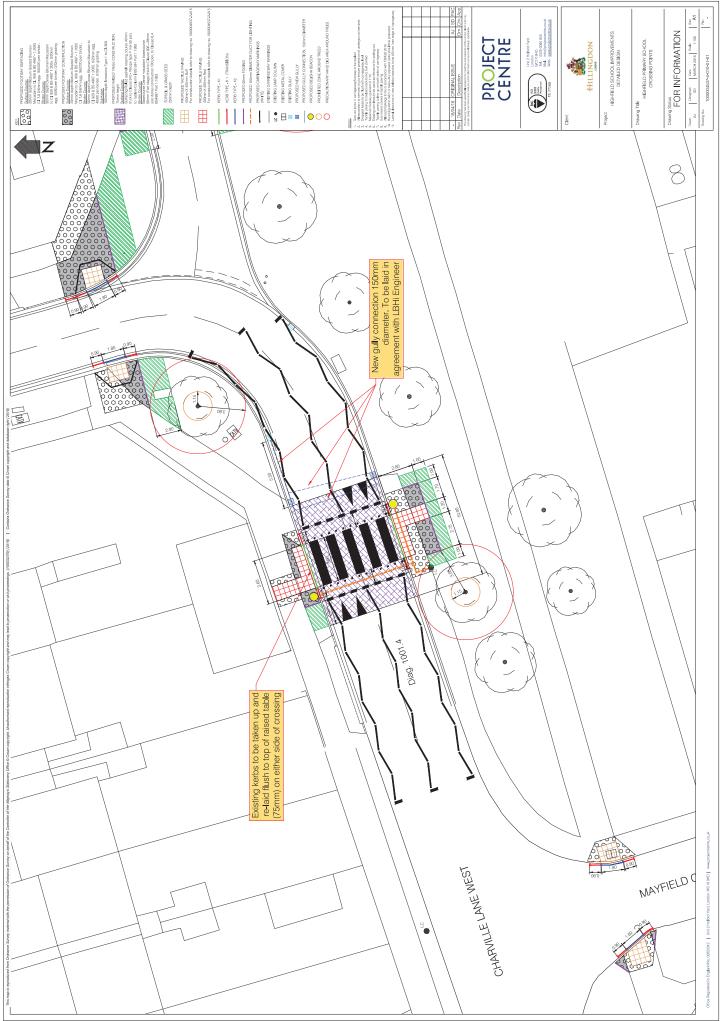






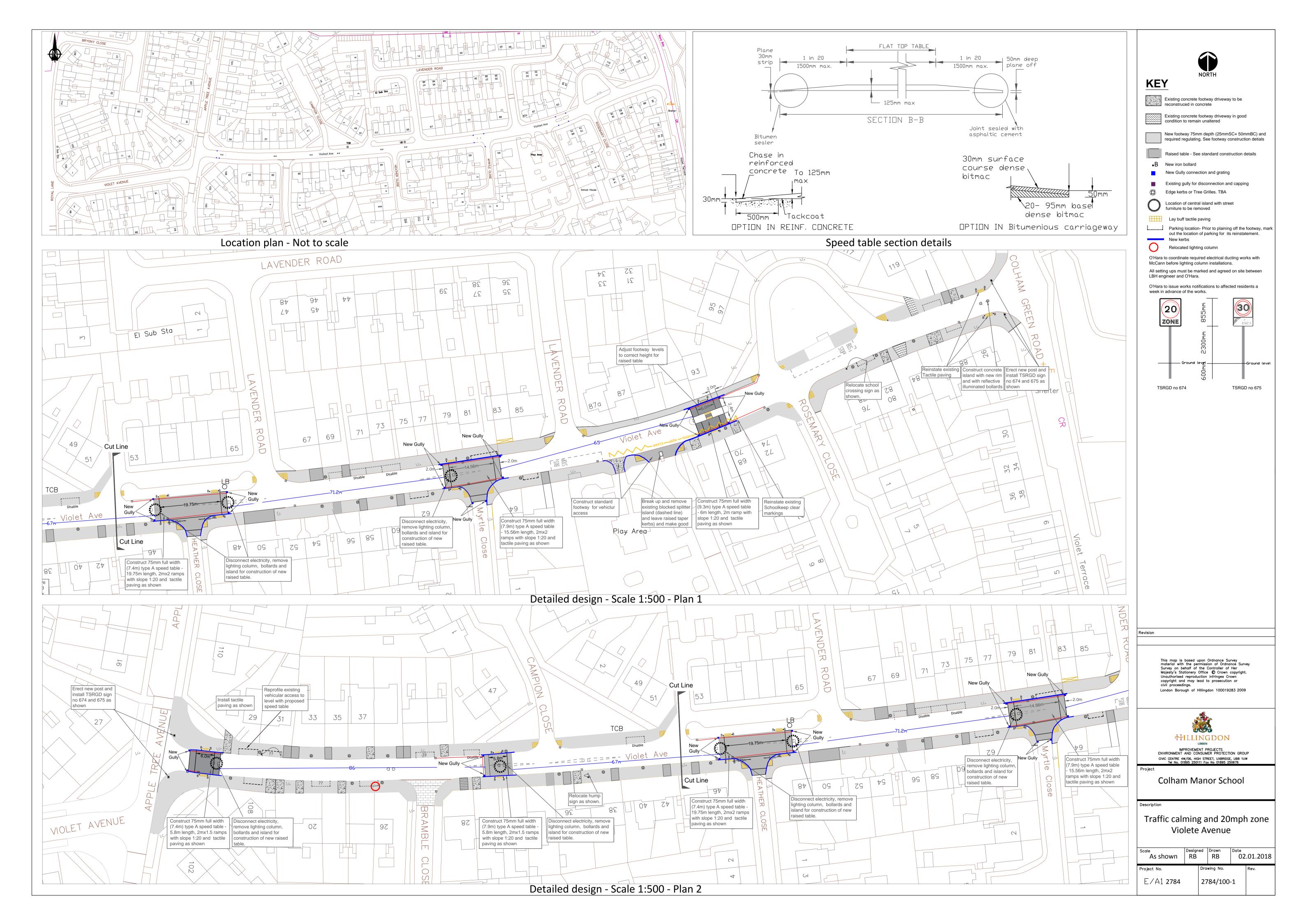


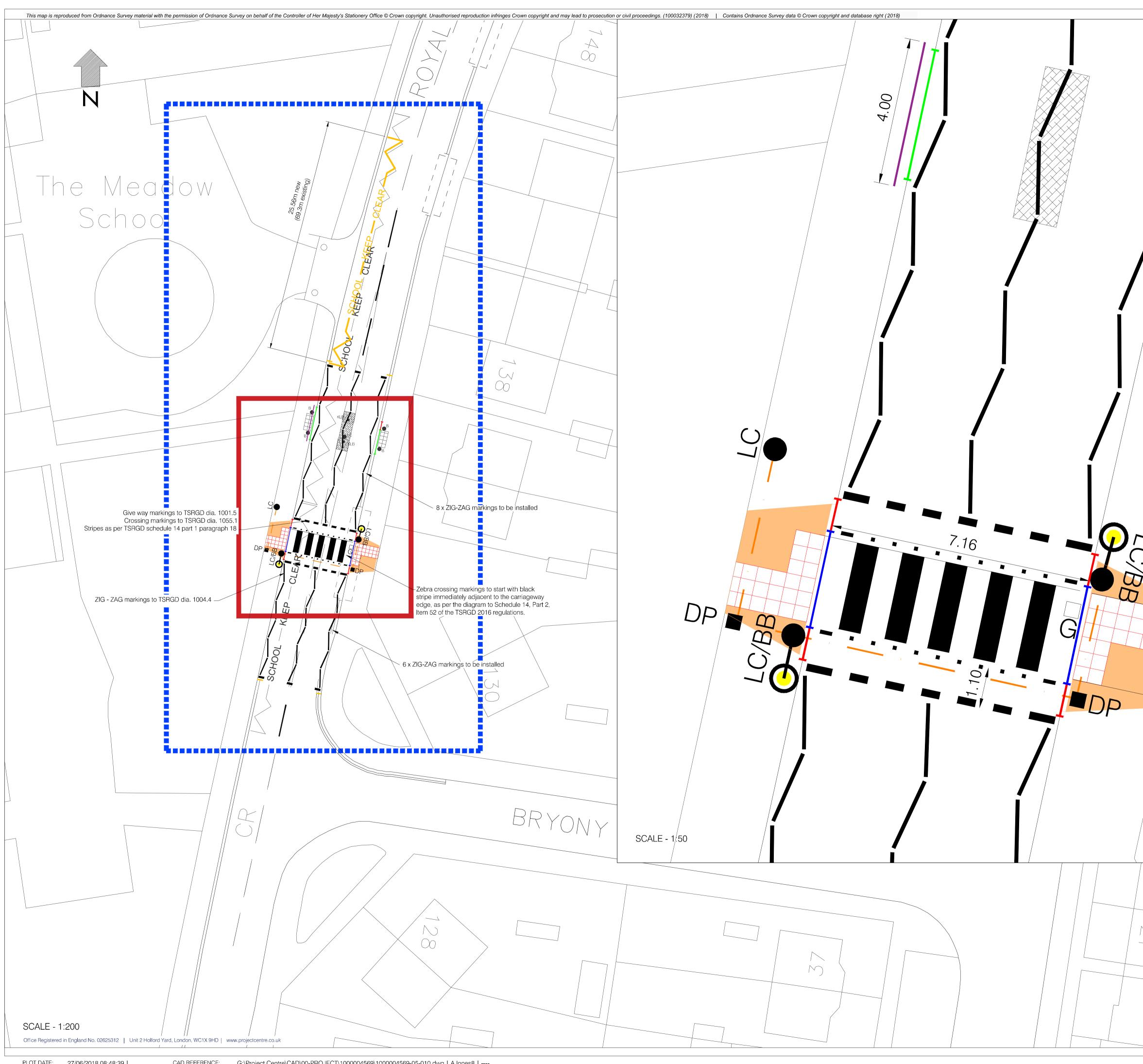




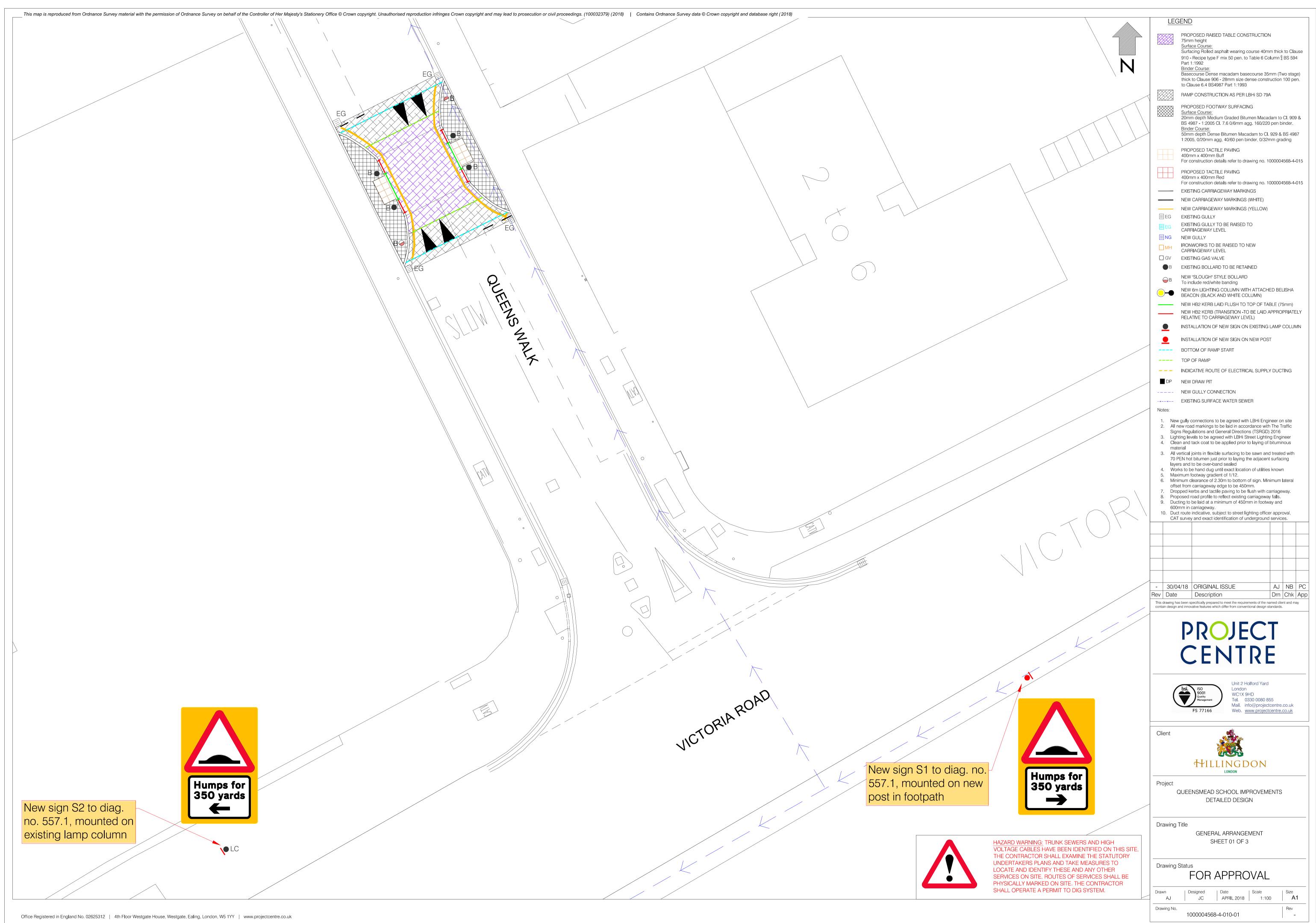
18/04/2018 15:15:47 CAD REFERENCE: G1Project Centrel/CAD/00-PROLECT/10000045371000004537-4-016-01.3-vg | Alones8 | ---

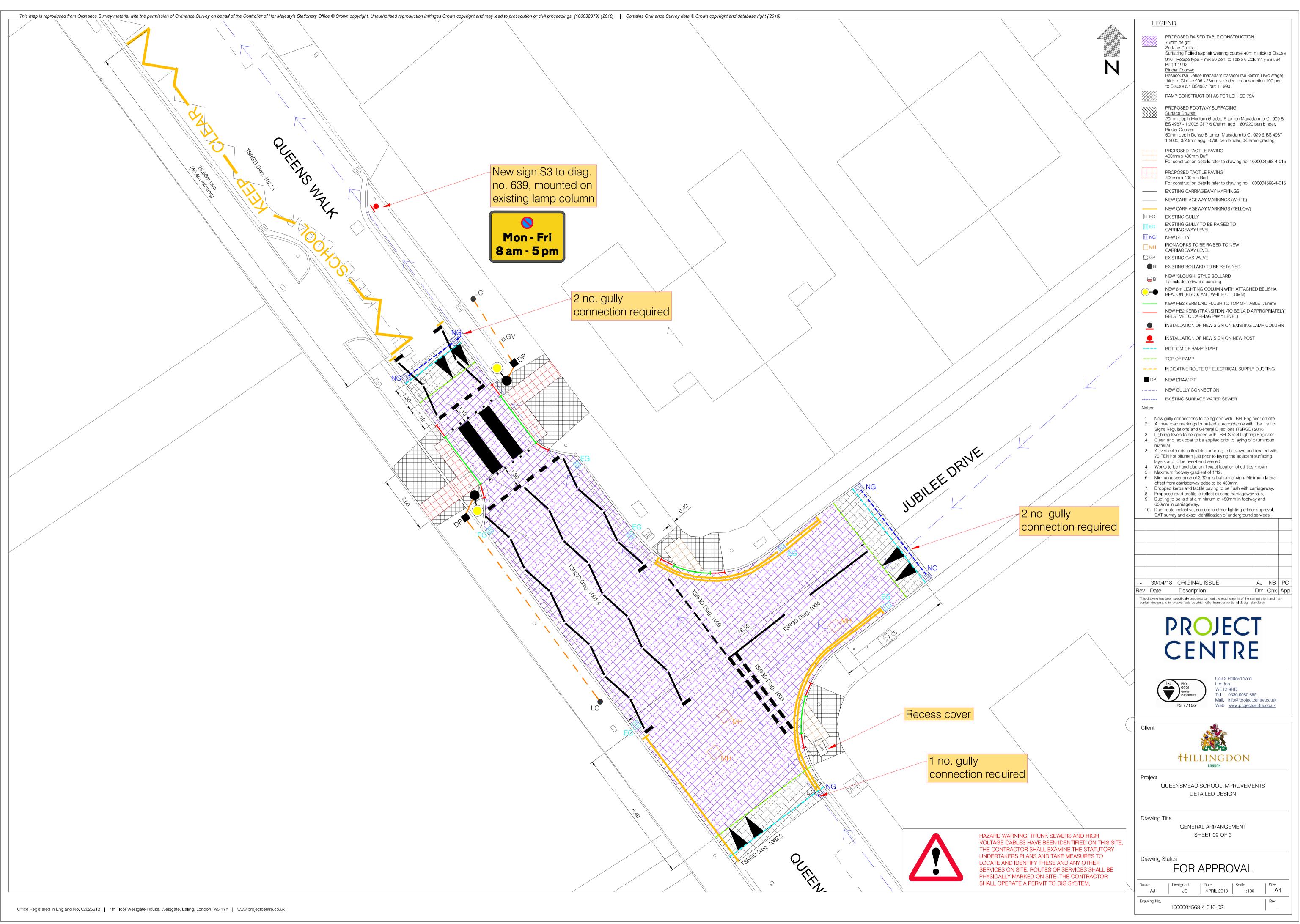
PLOT DATE:

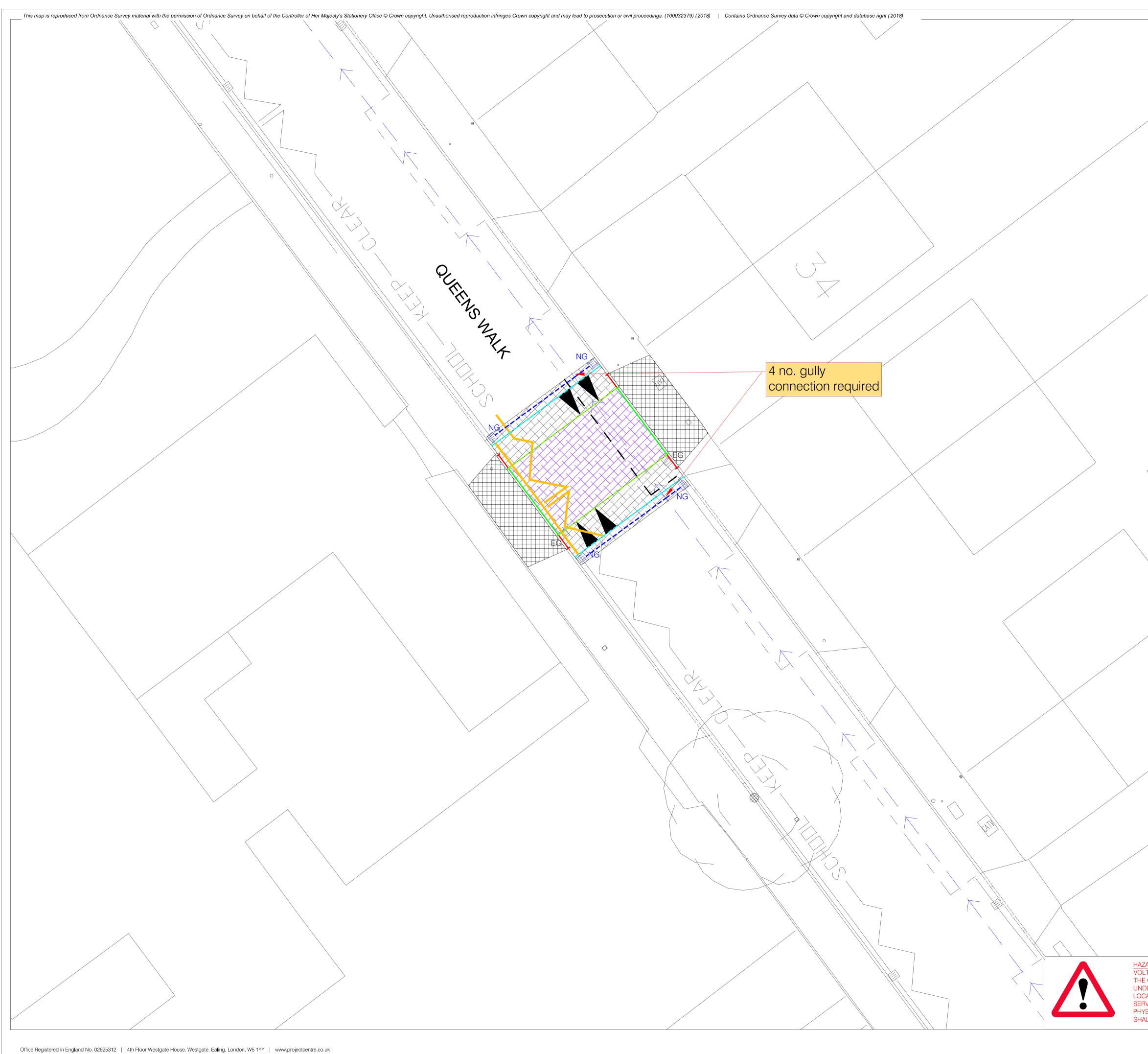




	LEGEND: FOOTWAY CONSTRUCTION. FOOTWAY TO BE REPROFILED/RECONSTRUCTED AS PER LBH SPECIFICATION.
	CARRIAGEWAY CONSTRUCTION. CARRIAGEWAY TO BE REPROFILED/RECONSTRUCTED AS PER LBH
	SPECIFICATION. TACTILE PAVING (RED BLISTER PAVING) AS
	PER SD 1000004569-05-015         LC/BB       6M LIGHTING COLUMN WITH ATTACHED         BELISHA BEACONS (BLACK AND WHITE COLUMN)
	NEW HB2 KERB
	NEW HB2 KERB (TRANSITION) NEW BN KERB LAID FLUSH WITH
	CARRIAGEWAY CARRIAGEWAY MARKINGS (WHITE)
	CARRIAGEWAY MARKINGS (YELLOW)
	ELECTRICAL SUPPLY DUCT (ORANGE DUCT)
	LIMIT OF WORKS      PEDESTRIAN GUARDRAIL
	EXISTING CARRIAGEWAY MARKINGS
	<ul> <li>● LC EXISTING LAMP COLUMN</li> <li>SC ■ SERVICE COVER TO BE ADJUSTED</li> </ul>
	G EXISTING GULLY GRATING TO BE REPLACED WITH A PEDESTRIAN FRIENDLY GRATING
	WITH A FEDESTRIAN FRIENDET GRAffing
	NOTES
	<ol> <li>All road markings and signage to be in accordance with Traffic Signs Regulations and General Directions (TSRGD) 2016.</li> </ol>
	2. Clean and tack coat to be applied prior to laying of bituminous material.
	<ol> <li>All vertical joints in flexible surfacing to be sawn and treated with 70 PEN hot bitumen just prior to laying the adjacent surfacing layers and to be over-band sealed</li> </ol>
	<ol> <li>Works to be hand dug until location of utilities known</li> <li>Maximum footway gradient of 1/12.</li> </ol>
	<ol> <li>Minimum clearance of 2.30m to bottom of sign.</li> <li>Dropped kerbs and tactile paving to be flush with carriageway.</li> </ol>
	<ol> <li>Proposed road profile to reflect existing carriageway falls.</li> <li>Ducting to be laid at a minimum of 450mm in footway</li> </ol>
	and 600mm in carriageway. 10. Duct route indicative, subject to street lighting officer approval, CAT survey and identification of underground
	services. 11. All measurements given in metres unless otherwise
	specified
.55 from Property Dundary	
nun Loc	
2.40	30/04/18         ORIGINAL ISSUE         JB         NB         PC
	Rev         Date         Description         Drn         Chk         App           This drawing has been specifically prepared to meet the requirements of the named client and may contain design and innovative features which differ from conventional design standards.         Image: Contain design standards and client and may contain design standards.         Image: Contain design standards and client and may contain design standards.
	PROJECT
	CENTRE
	Unit 2 Holford Yard London WC1X 9HD
	Quality       Tel.       0330 0080 855         FS 77166       Mail.       info@projectcentre.co.uk
	Client
	₩ILLINGDON
	LONDON
	Project MEADOW HIGH SCHOOL ZEBRA CROSSING DETAILED DESIGN
	Drawing Title
	GENERAL ARRANGEMENT
	Drawing Status FOR APPROVAL
	Drawn     Designed     Date     Scale     Size       JB     JC     APR 2018     AS SHOWN     A1
	Drawing No. Rev 1000004569-05-010-01 -







PLOT DATE: 30/04/2018 15:07:31

	LEG	END	
		PROPOSED RAISED TABLE CONSTRUCTION 75mm height <u>Surface Course:</u> Surfacing Rolled asphalt wearing course 40mm thick to Clause	
N		910 - Recipe type F mix 50 pen. to Table 6 Column $\frac{6}{4}$ BS 594 Part 1:1992 <u>Binder Course:</u> Basecourse Dense macadam basecourse 35mm (Two stage)	
		thick to Clause 906 - 28mm size dense construction 100 pen. to Clause 6.4 BS4987 Part 1:1993 RAMP CONSTRUCTION AS PER LBHi SD 79A	
		PROPOSED FOOTWAY SURFACING Surface Course:	
		20mm depth Medium Graded Bitumen Macadam to Cl. 909 & BS 4987 - 1:2005 Cl. 7.6 0/6mm agg. 160/220 pen binder. Binder Course:	
		50mm depth Dense Bitumen Macadam to Cl. 929 & BS 4987 1:2005, 0/20mm agg, 40/60 pen binder, 0/32mm grading	
		PROPOSED TACTILE PAVING 400mm x 400mm Buff For construction details refer to drawing no. 1000004568-4-015	
		PROPOSED TACTILE PAVING 400mm x 400mm Red For construction details refer to drawing no. 1000004568-4-015	
		EXISTING CARRIAGEWAY MARKINGS NEW CARRIAGEWAY MARKINGS (WHITE)	
	III EG	NEW CARRIAGEWAY MARKINGS (YELLOW) EXISTING GULLY EXISTING GULLY TO BE RAISED TO	
	III NG	CARRIAGEWAY LEVEL NEW GULLY IRONWORKS TO BE RAISED TO NEW	
	☐ MH	CARRIAGEWAY LEVEL EXISTING GAS VALVE	
	● B ⊖ B	EXISTING BOLLARD TO BE RETAINED NEW "SLOUGH" STYLE BOLLARD To include red/white banding	
		NEW 6m LIGHTING COLUMN WITH ATTACHED BELISHA BEACON (BLACK AND WHITE COLUMN)	
		NEW HB2 KERB LAID FLUSH TO TOP OF TABLE (75mm) NEW HB2 KERB (TRANSITION -TO BE LAID APPROPRIATELY RELATIVE TO CARRIAGEWAY LEVEL)	
		INSTALLATION OF NEW SIGN ON EXISTING LAMP COLUMN	
		BOTTOM OF RAMP START TOP OF RAMP	
	DP	INDICATIVE ROUTE OF ELECTRICAL SUPPLY DUCTING	
		NEW DRAW PIT NEW GULLY CONNECTION EXISTING SURFACE WATER SEWER	
	Notes:		
	2. All n Sign	gully connections to be agreed with LBHi Engineer on site ew road markings to be laid in accordance with The Traffic is Regulations and General Directions (TSRGD) 2016 ting levels to be agreed with LBHi Street Lighting Engineer	
	4. Clea mate 3. All v	in and tack coat to be applied prior to laying of bituminous	
	4. Worl 5. Maxi	rs and to be over-band sealed ks to be hand dug until exact location of utilities known imum footway gradient of 1/12.	
	offse 7. Drop	mum clearance of 2.30m to bottom of sign. Minimum lateral et from carriageway edge to be 450mm. oped kerbs and tactile paving to be flush with carriageway. oosed road profile to reflect existing carriageway falls.	
	9. Duct 600r 10. Duct	ting to be laid at a minimum of 450mm in footway and nm in carriageway. t route indicative, subject to street lighting officer approval,	
		survey and exact identification of underground services.	
	- 30/04 Rev Date	4/18 ORIGINAL ISSUE AJ NB PC Description Drn Chk Ap	
	This drawing ha	s been specifically prepared to meet the requirements of the named client and may and innovative features which differ from conventional design standards.	
		PROJECT	
		CENTRE	
			_
	(	bsi. Iso 9001 WC1X 9HD	
		Quality ManagementWeitx 911DFS 77166Tel.0330 0080 855Mail.info@projectcentre.co.ukWeb.www.projectcentre.co.uk	
	Client		
		HILLINGDON	
	Project	QUEENSMEAD SCHOOL IMPROVEMENTS	-
		DETAILED DESIGN	
	Drawing <sup>-</sup>		-
ARD WARNING: TRUNK SEWERS AND HIGH TAGE CABLES HAVE BEEN IDENTIFIED ON THIS SITE.	-	GENERAL ARRANGEMENT SHEET 03 OF 3	
CONTRACTOR SHALL EXAMINE THE STATUTORY DERTAKERS PLANS AND TAKE MEASURES TO CATE AND IDENTIFY THESE AND ANY OTHER	Drawing		-
VICES ON SITE. ROUTES OF SERVICES SHALL BE SICALLY MARKED ON SITE. THE CONTRACTOR		FOR APPROVAL	_
	Drawn AJ Drawing No.	Designed     Date     Scale     Size       JC     APRIL 2018     1:100     A1	_
		1000004568-4-010-03 -	